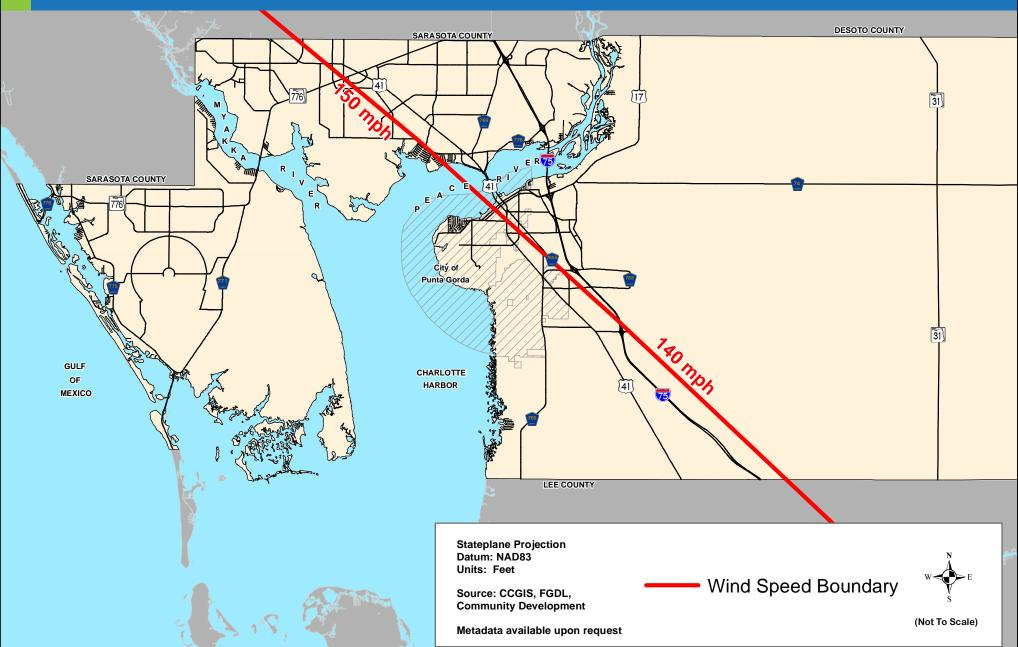
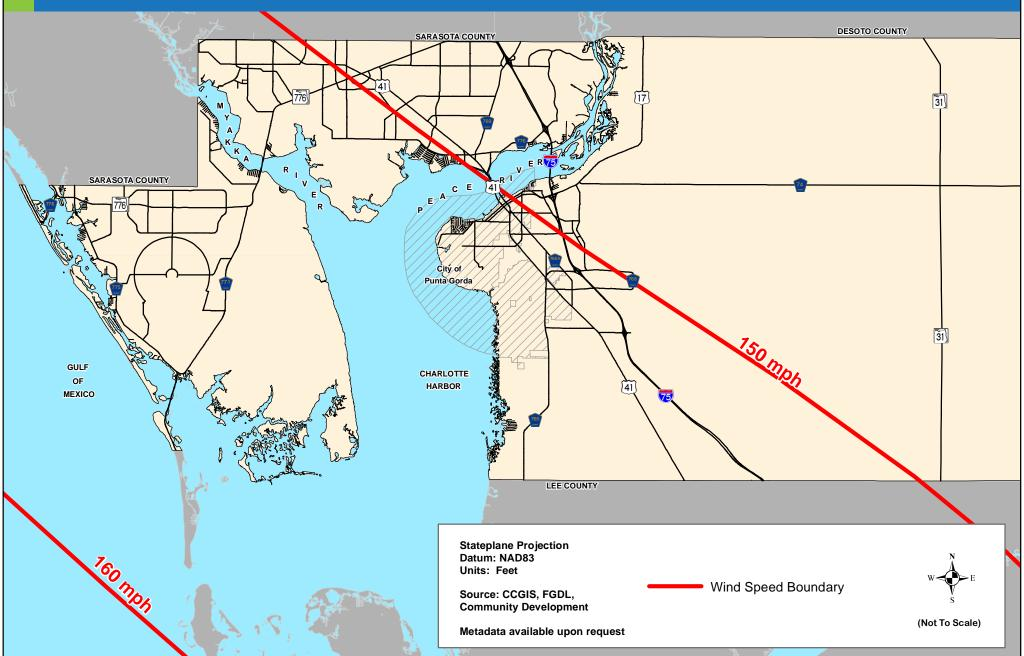
Risk Category I - Buildings and Structures





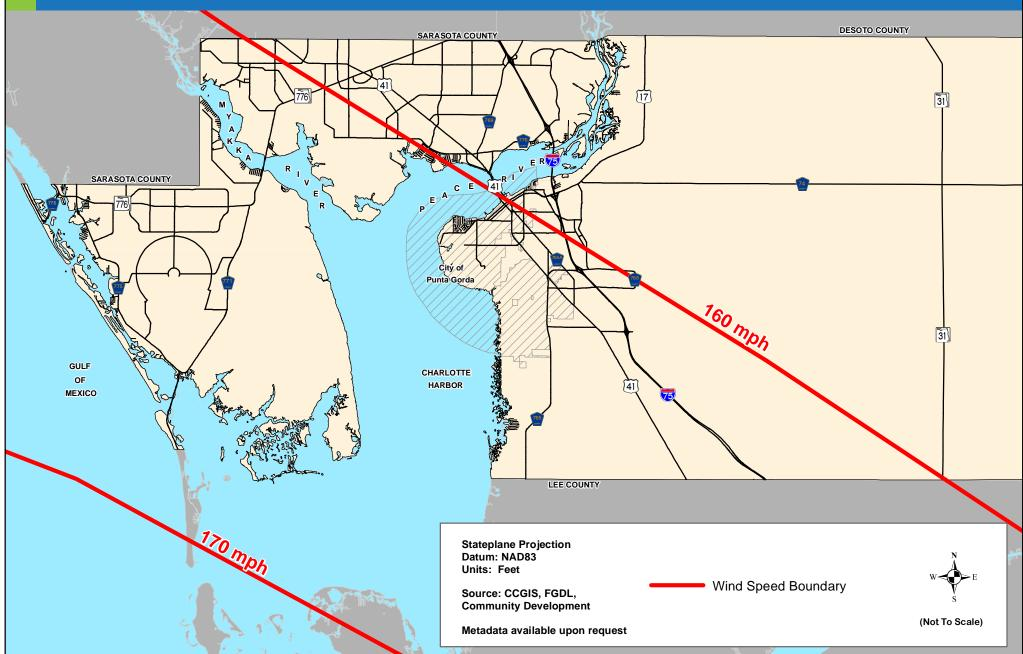
Risk Category II - Buildings and Structures





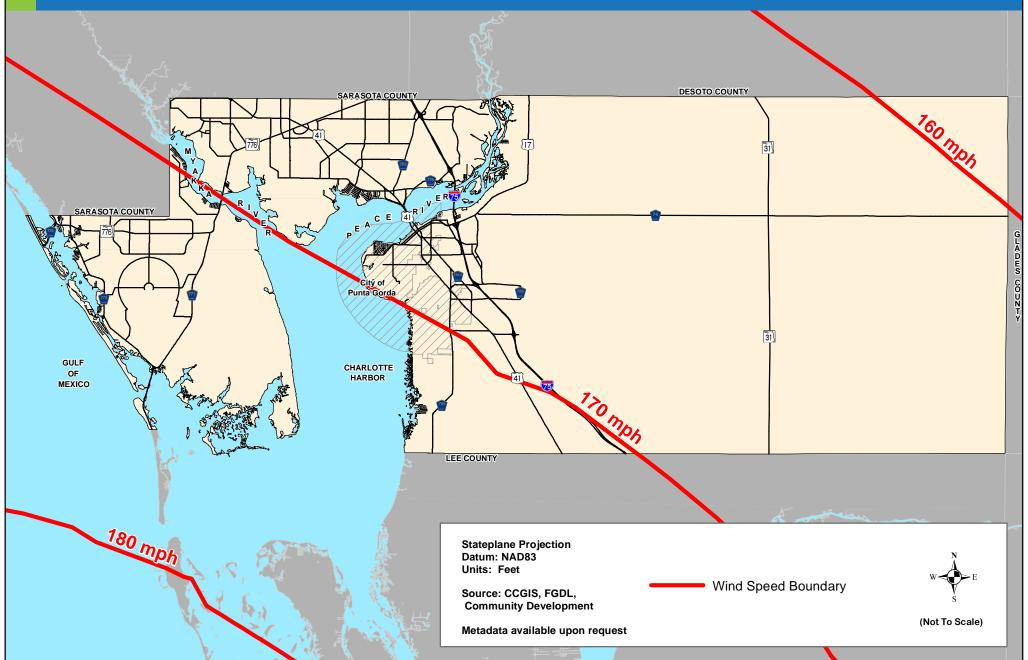
Risk Category III - Buildings and Structures





Risk Category IV - Buildings and Structures





This map is a representation of compiled public information. It is believed to be an accurate and true depiction for the stated purpose, but Charlotte County and its employees make no guaranties, implied or otherwise, to the accuracy, or completeness. We therefore do not accept any responsibilities as to its use. This is not a survey or is it to be used for design. Reflected Dimensions are for informational purposes only and may have been rounded to the nearest tenth. Proceeding the process of th

© Copyright 2020 Port Charlotte, FL by Charlotte County
Updated: 11/17/2020 2:49:51 PM by: Vance - 3526
M:\Departments\LIS\Projects\Website\Soloder\WebsiteMapProjects\wind-risk-category-4.mxd