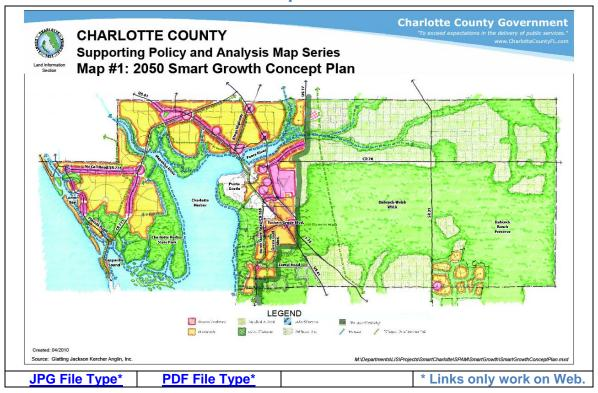
SUPPORTING DATA AND ANALYSIS MAP SERIES - "SPAM Series"

INDEX OF MAPS

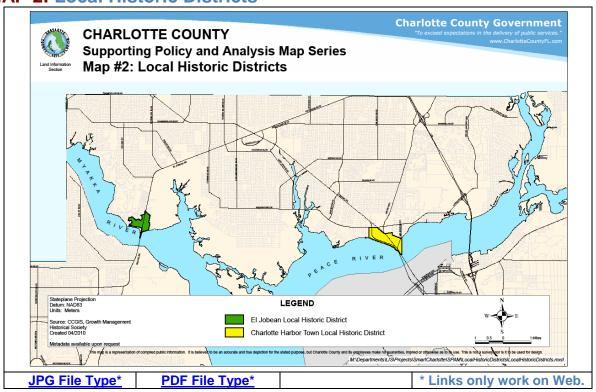
- Map 1: 2050 Smart Growth Concept Plan
- Map 2: Local Historic Districts
- Map 3: Archaeological Predictive Model
- Map 4: Scenic Highway Map
- Map 5: Burnt Store Area
- Map 6: US 17 Planning Area Greenways and Flowways
- Map 7: Babcock Ranch Community Master Land Plan
- Map 8: Babcock Ranch Community Primary Greenway Plan
- Map 9: Babcock Ranch Community Master Drainage
- Map 10: Babcock Ranch Community Master Internal Circulation Plan
- Map 11: Prior to Land Removal, Draft Neighborhood Framework
- Map 12: Areas Removed from the (1997-2010) Urban Service Area
- Map 13: Areas included within the Urban Service Area
- Map 14: Vacant Lots by General Future Land Use
- Map 15: Developed Lots by General Future Land Use
- Map 16: TDR Sending and Receiving Zones
- Map 17: TDU Sending and Receiving Zones
- Map 18: Revitalizing Neighborhoods 2030 Future Land Use
- Map 19: Revitalizing Neighborhoods Zoning
- Map 20: Revitalizing Neighborhoods Existing Land Use
- Map 21: Maturing Neighborhoods 2030 Future Land Use
- Map 22: Maturing Neighborhoods Zoning
- Map 23: Maturing Neighborhoods Existing Land Use
- Map 24: Emerging Neighborhoods 2030 Future Land Use
- Map 25: Emerging Neighborhoods Zoning
- Map 26: Emerging Neighborhoods Existing Land Use
- Map 27: Managed Neighborhoods Future Land Use
- Map 28: Managed Neighborhoods Zoning
- Map 29: Managed Neighborhoods Existing Land Use
- Map 30: Broadly Defined Communities
- Map 31: General Location and Adjacent Communities
- Map 32: Southwest Florida Regional Future Land Use Map, 2030
- Map 33: Desoto County 2030 Future Land Use Map
- Map 34: City of Punta Gorda Existing Land Use
- Map 35: Charlotte County Existing Land Use
- Map 36: Vacant Land within the 1997-2010 USA by FLUM
- Map 37: Solid Waste Facilities
- Map 38: Emergency Facilities
- Map 39: Fire/EMS Stations and Response Times
- Map 40: Human Services Facilities
- Map 41: Health Facilities
- Map 42: Justice Facilities
- Map 43: General Administration Facilities
- Map 44: Historic Resources
- Map 45: Beaches, Estuarine Systems and Shorelines
- Map 46: 2030 Growth Model
- Map 47: 2050 Growth Model

- Map 48: Air Quality Permit Restrictions
- Map 49: Potential Point Sources of Groundwater Contamination
- Map 50: Rare and Imperiled Communities
- Map 51: Florida Land Use Covers and Forms Classification System
- Map 52: State and Federally Owned Lands for Conservation and Preservation
- Map 53: Aquatic Preserves
- Map 54: Charlotte Harbor Watershed
- Map 55: Lemon Bay Watershed
- Map 56: Peace River Basin
- Map 57: Myakka River Basin
- Map 58: Alligator Creek
- Map 59: Water Quality Sampling Stations
- Map 60: Seagrass Beds
- Map 61: Water Related Uses Mid and West County
- Map 62: Water Related Uses Mid and South County
- Map 63: Seagrass Scarring
- Map 64: Landfalling Storm Surge Zones
- Map 65: Coastal Planning Area Existing Land Uses
- Map 66: Future Land Uses within the Coastal Planning Area
- Map 67: Coastal Planning Infrastructure
- Map 68: Coastal Planning Area FLUCCS
- Map 69: Coastal Planning Area Flood Zones
- Map 70: Historical Resources within the Coastal Planning Area
- Map 71: Drainage Basins
- Map 72: Impaired Water Bodies
- Map 73: Master Stormwater Management Plan Priority Basins
- Map 74: Greater Port Charlotte Structure Replacement Map
- Map 75: Watersheds
- Map 76: Canals and Man-Made Waterways
- Map 77: Water Management Districts
- Map 78: Stormwater Management MSBUs
- Map 79: West County Street and Drainage MSBUs
- Map 80: Mid County Street and Drainage MSBUs
- Map 81: South and East County Street and Drainage MSBUs
- Map 82: Waterway Maintenance MSBUs
- Map 83: Certificated Potable Water Supply Areas
- Map 84: Major Water Supply Facilities
- Map 85: Well Sites
- Map 86: Certificated Sanitary Sewer Utility Areas
- Map 87: Wastewater Treatment Facilities
- Map 88: CCU Sewer Expansion MSBUs
- Map 89: On-Site Septic Systems
- Map 90: Reclaimed Water and Water Reuse Facilities
- Map 91: Library Facilities
- Map 92: County Owned Park and Recreation Facilities
- Map 93: County Owned Environmental Parks
- Map 94: Charlotte County and Coordinating Jurisdictions
- Map 95: City of Punta Gorda Proposed Annexations

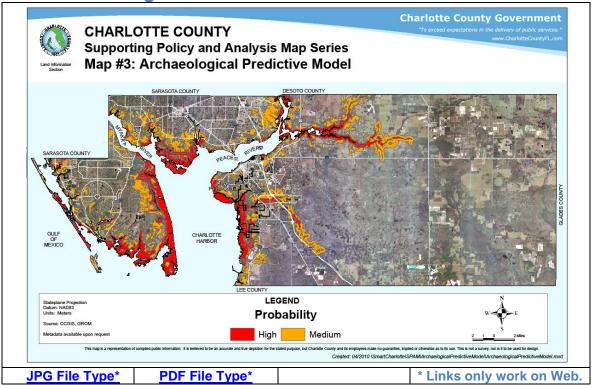
MAP 1: 2050 Smart Growth Concept Plan



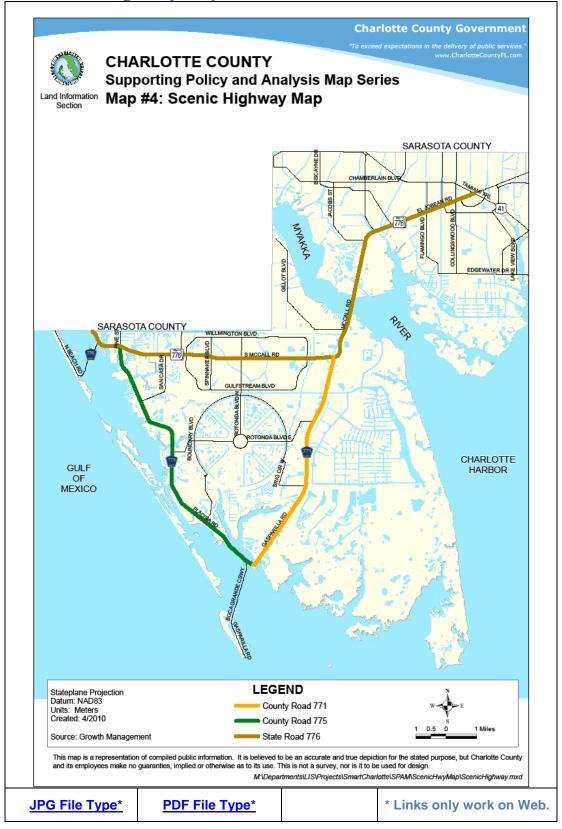
MAP 2: Local Historic Districts



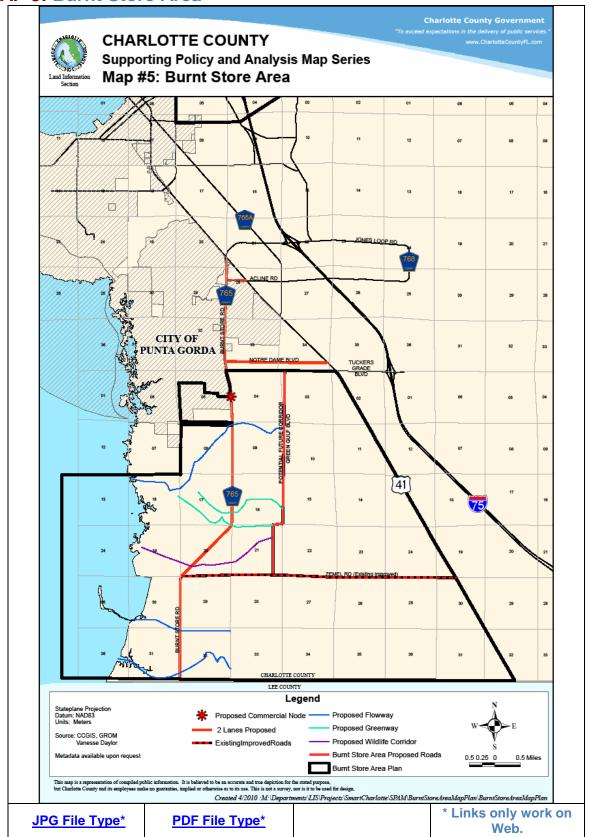
MAP 3: Archaeological Predictive Model



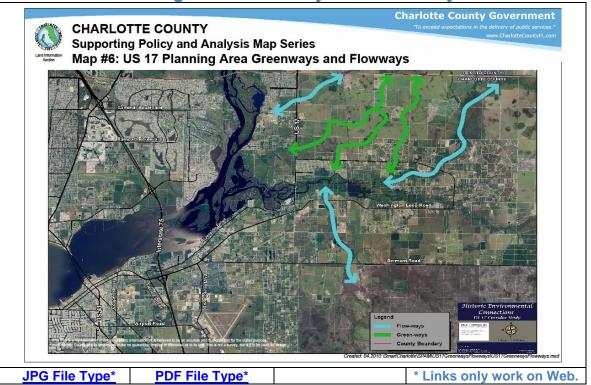
MAP 4: Scenic Highway Map



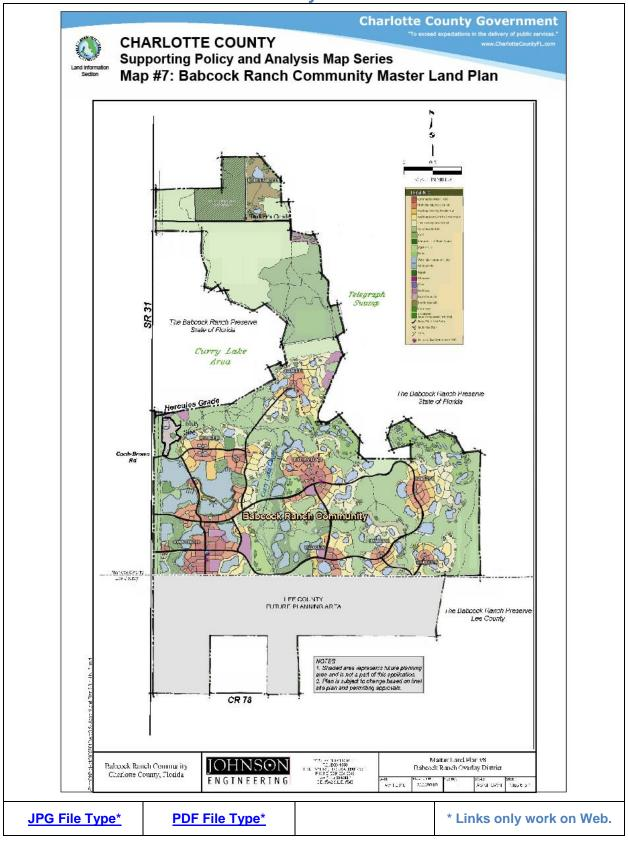
MAP 5: Burnt Store Area



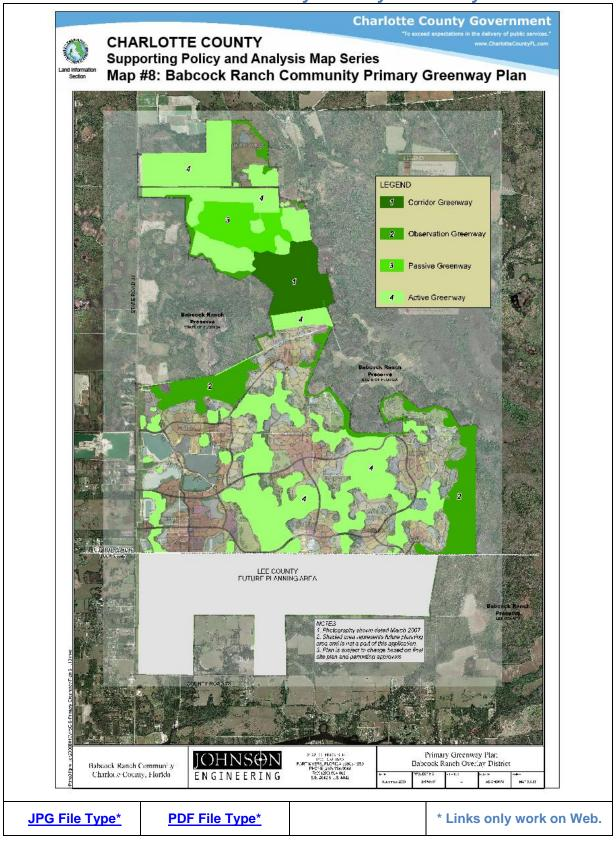
MAP 6: US 17 Planning Area Greenways and Flowways



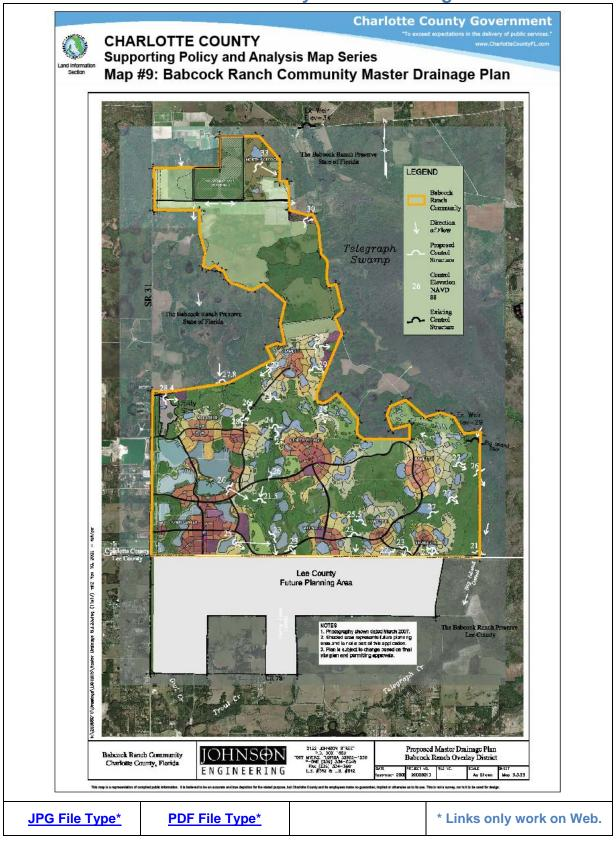
MAP 7: Babcock Ranch Community Master Land Plan



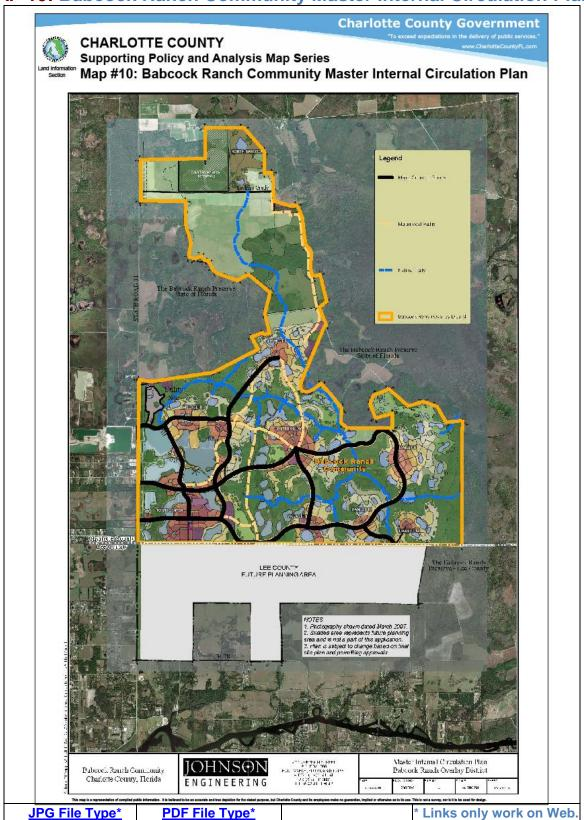
MAP 8: Babcock Ranch Community Primary Greenway Plan



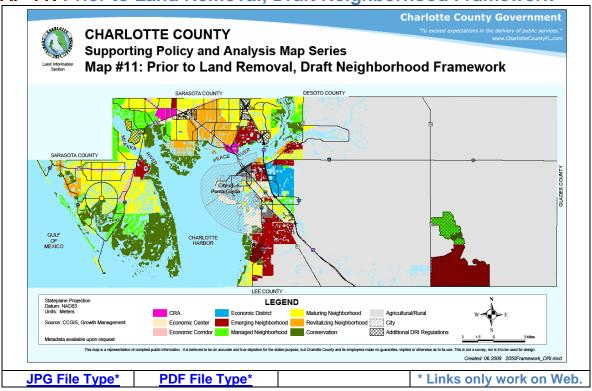
MAP 9: Babcock Ranch Community Master Drainage



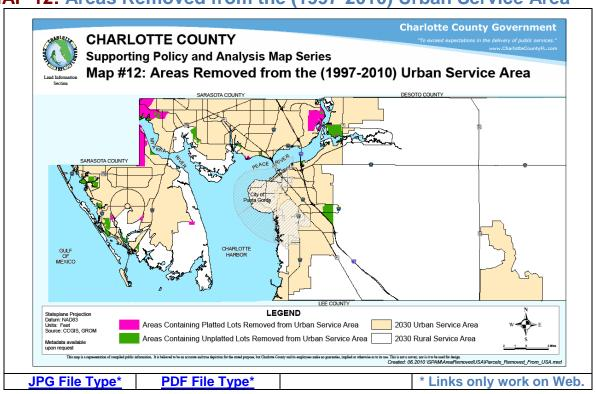
MAP 10: Babcock Ranch Community Master Internal Circulation Plan



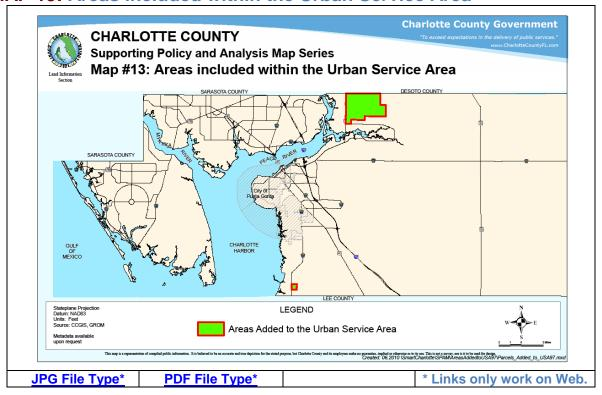




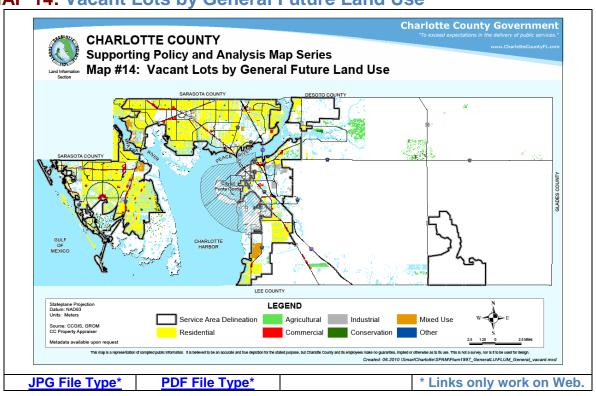
MAP 12: Areas Removed from the (1997-2010) Urban Service Area



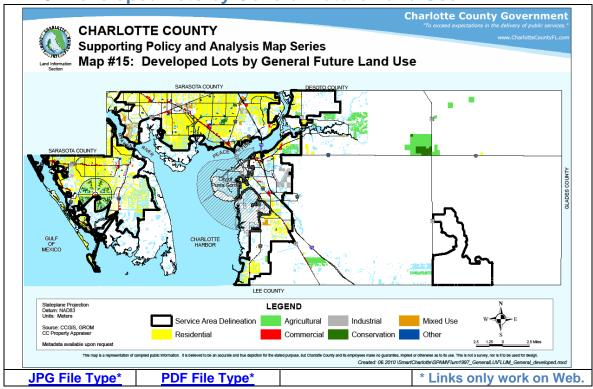
MAP 13: Areas included within the Urban Service Area



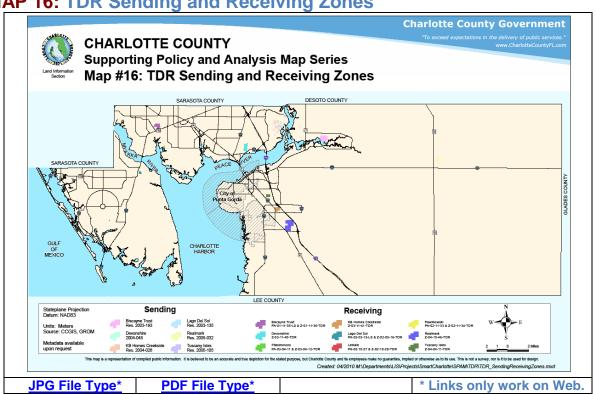
MAP 14: Vacant Lots by General Future Land Use



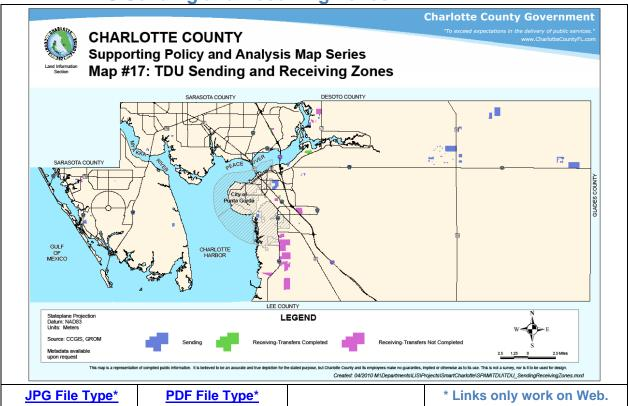




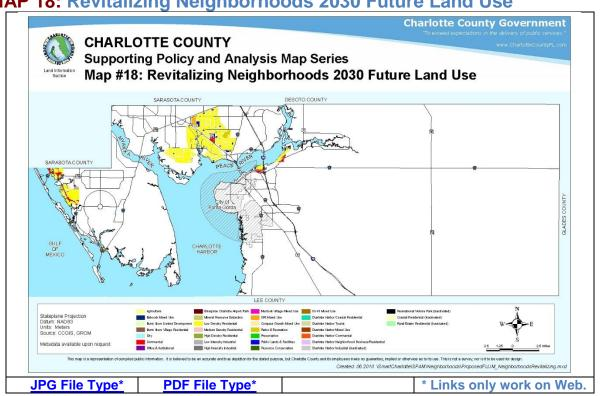
MAP 16: TDR Sending and Receiving Zones



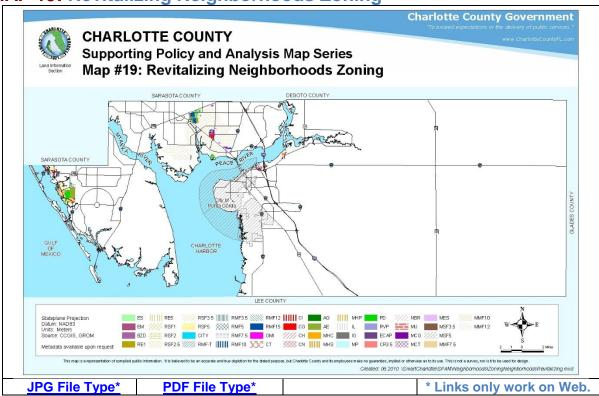




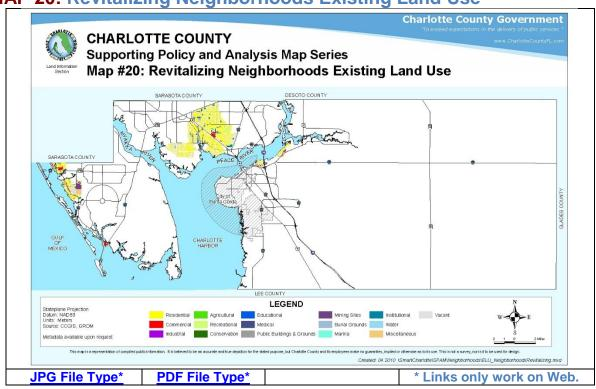
MAP 18: Revitalizing Neighborhoods 2030 Future Land Use



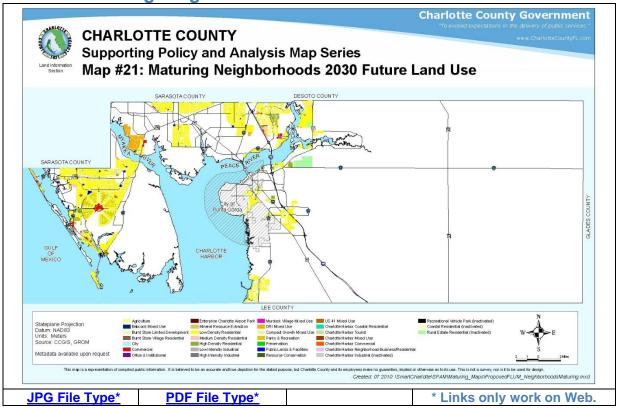




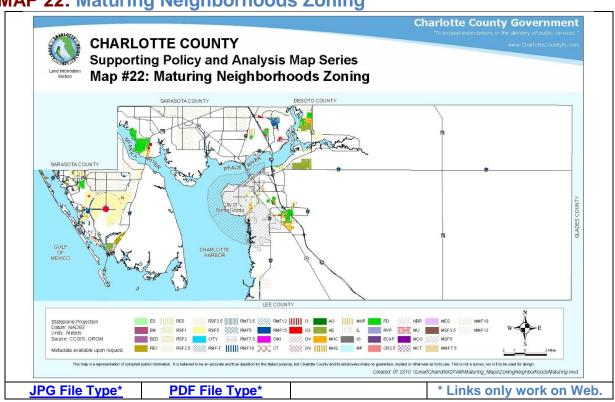
MAP 20: Revitalizing Neighborhoods Existing Land Use



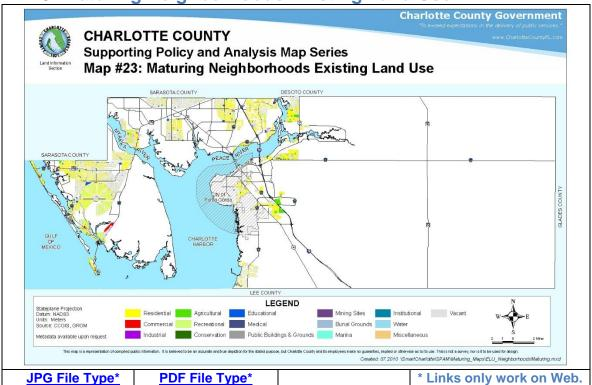
MAP 21: Maturing Neighborhoods 2030 Future Land Use



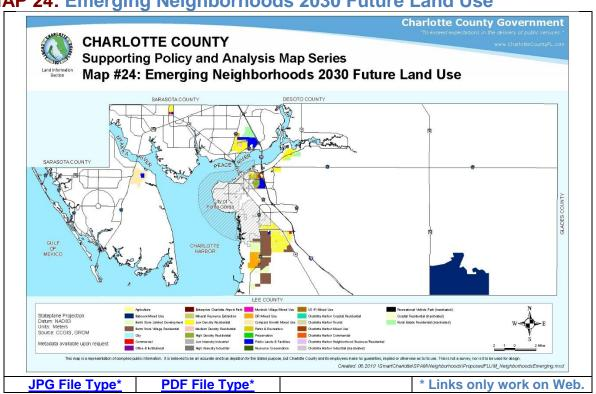
MAP 22: Maturing Neighborhoods Zoning



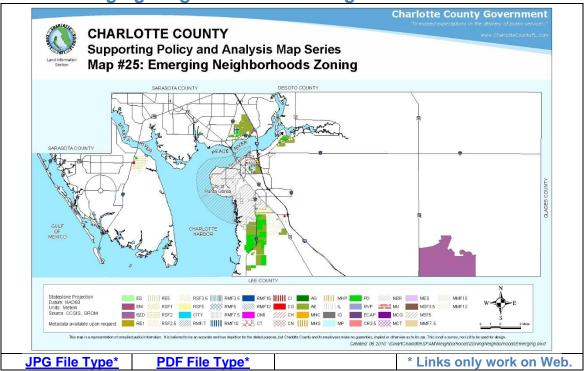
MAP 23: Maturing Neighborhoods Existing Land Use



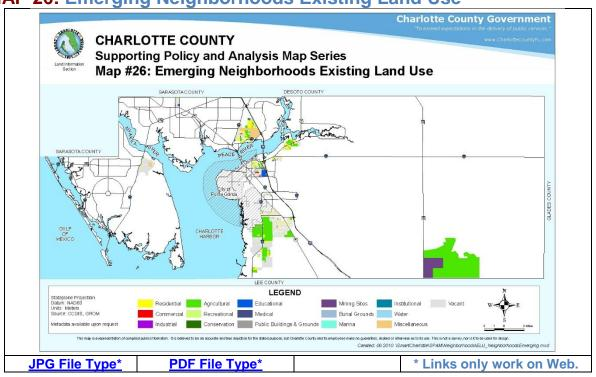
MAP 24: Emerging Neighborhoods 2030 Future Land Use



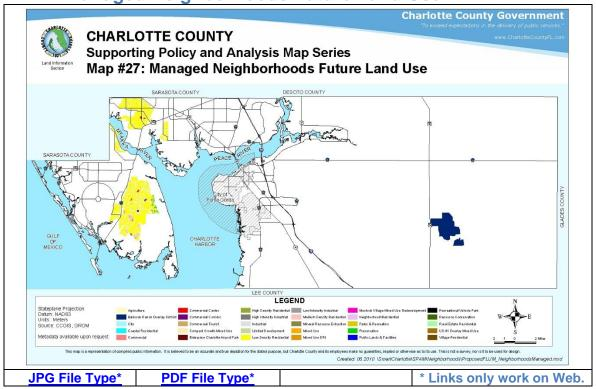




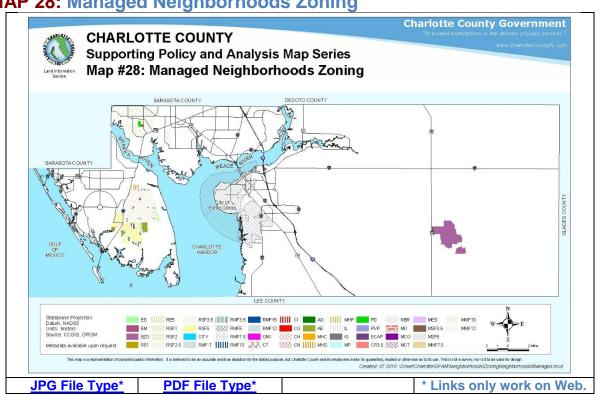
MAP 26: Emerging Neighborhoods Existing Land Use



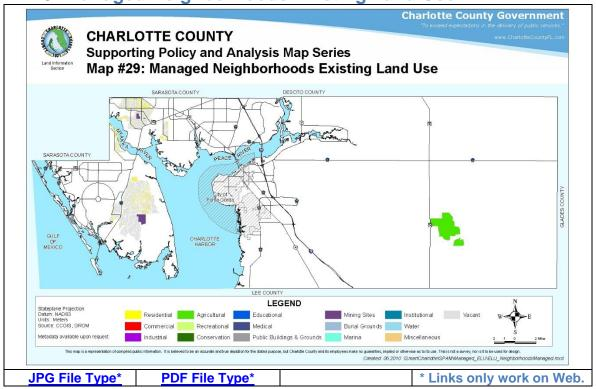




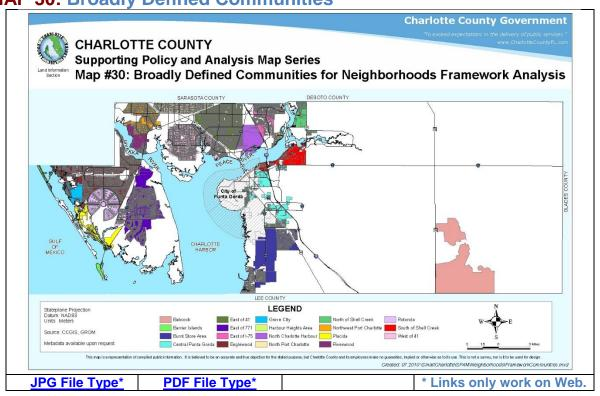
MAP 28: Managed Neighborhoods Zoning



MAP 29: Managed Neighborhoods Existing Land Use



MAP 30: Broadly Defined Communities



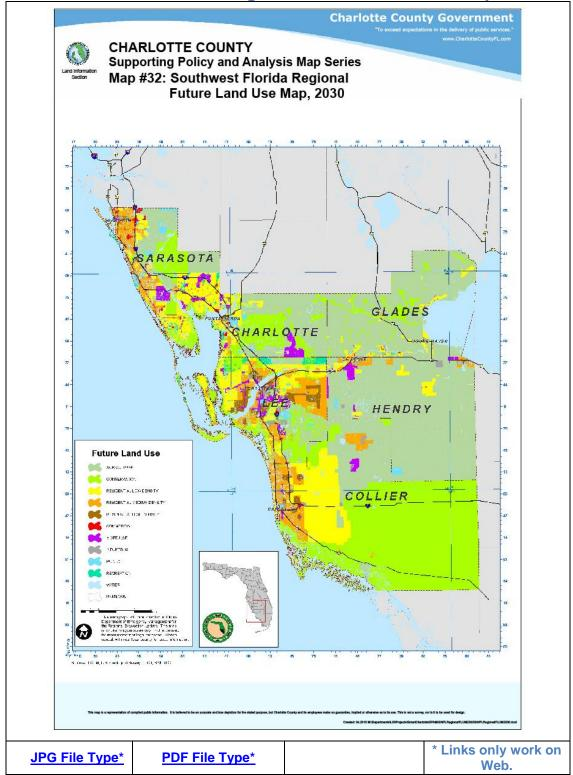
MAP 31: General Location and Adjacent Communities CHARLOTTE COUNTY Supporting Policy and Analysis Map Series Map #31: General Location and Adjacent Communities DESOTO GLADES HENDRY COLLIER State of Florida Counties Charlotte County Area of Map Extent LEGEND Incorporated Cities

PDF File Type*

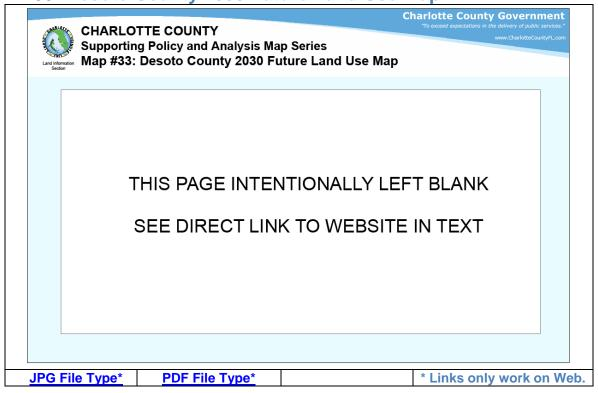
JPG File Type*

* Links only work on Web.

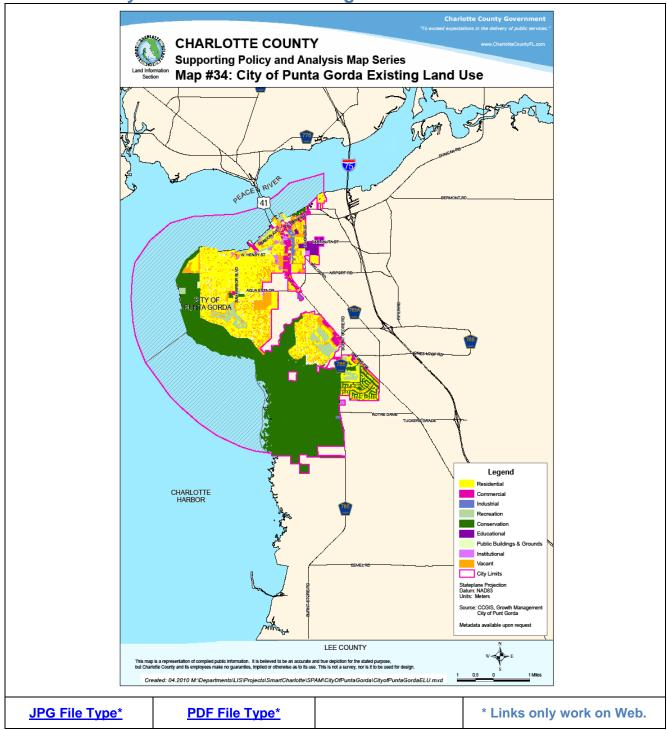
MAP 32: Southwest Florida Regional Future Land Use Map, 2030



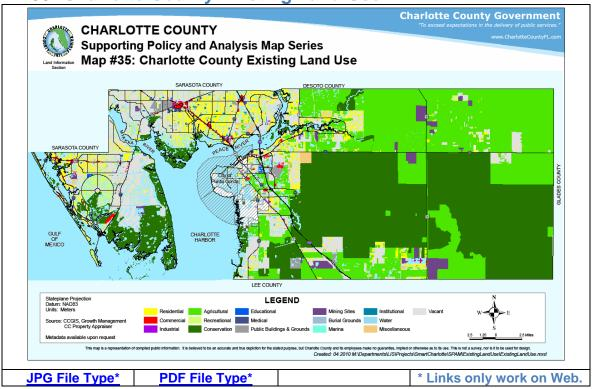
MAP 33: Desoto County 2030 Future Land Use Map



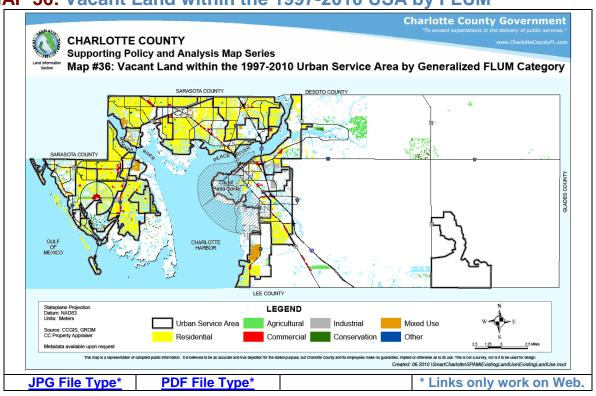
MAP 34: City of Punta Gorda Existing Land Use



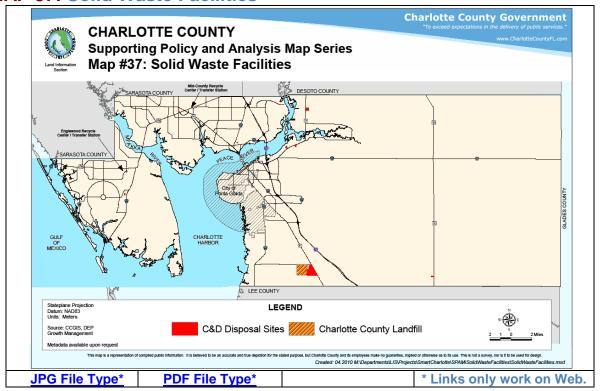
MAP 35: Charlotte County Existing Land Use



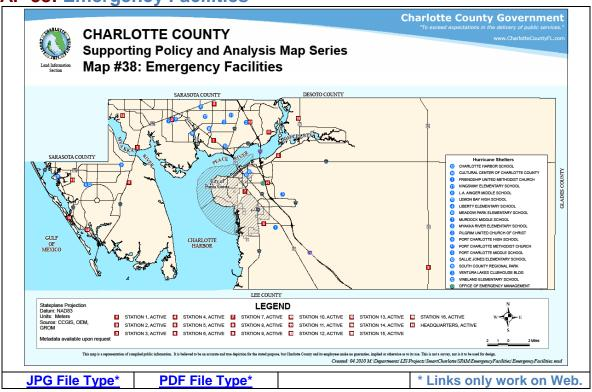
MAP 36: Vacant Land within the 1997-2010 USA by FLUM



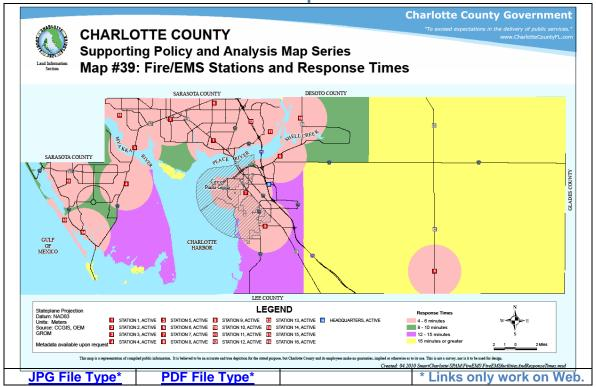
MAP 37: Solid Waste Facilities



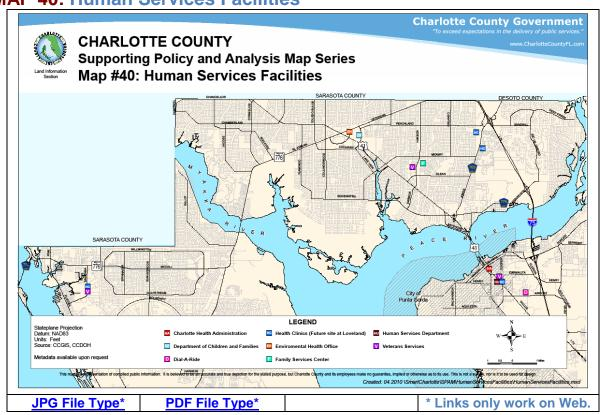
MAP 38: Emergency Facilities



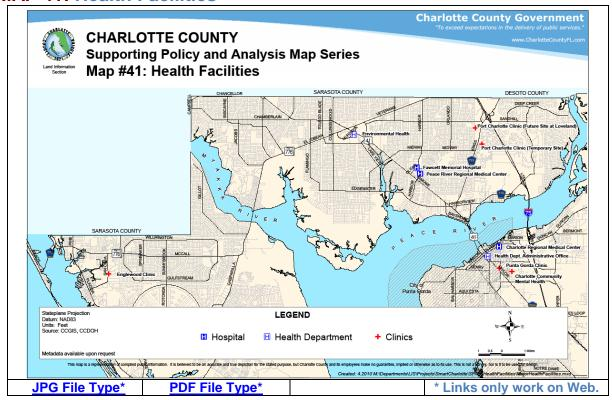
MAP 39: Fire/EMS Stations and Response Times



MAP 40: Human Services Facilities



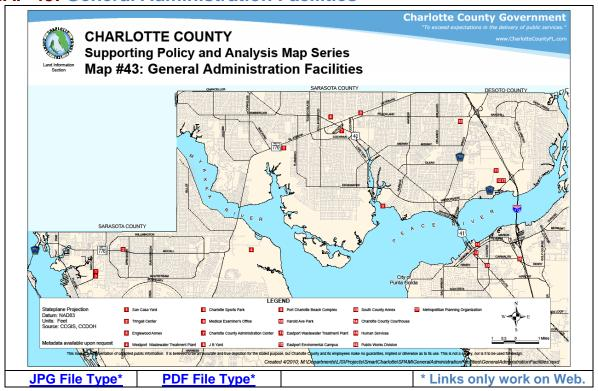
MAP 41: Health Facilities



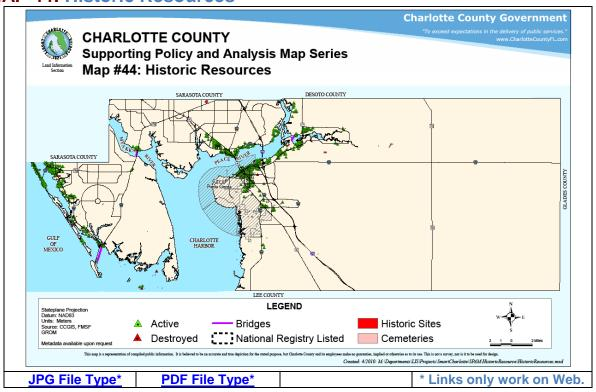
MAP 42: Justice Facilities



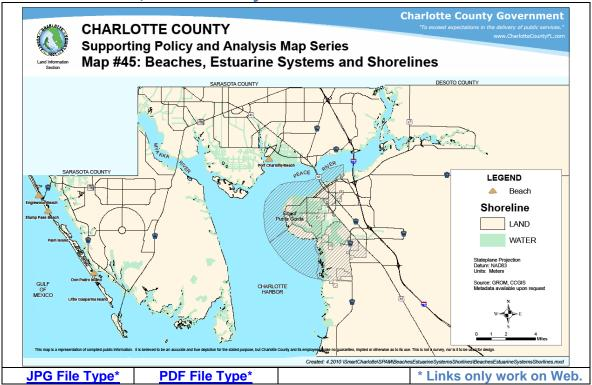
MAP 43: General Administration Facilities



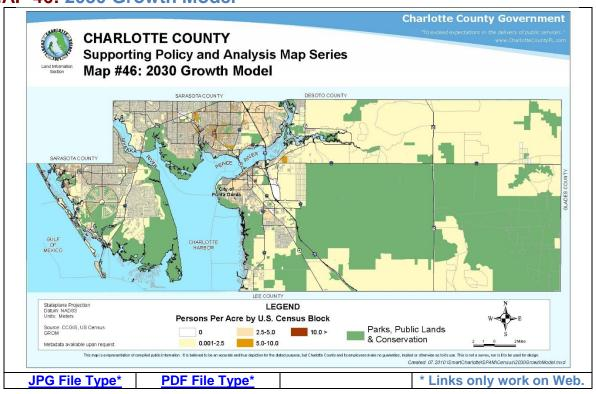
MAP 44: Historic Resources



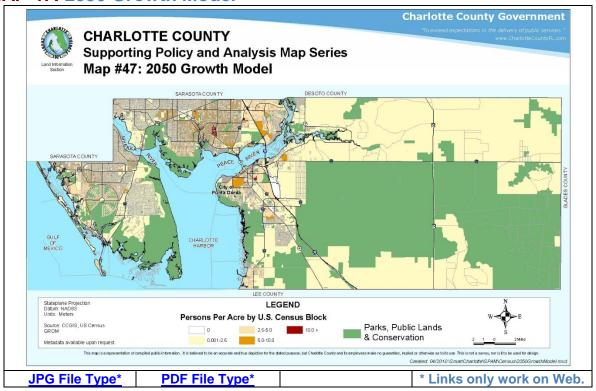
MAP 45: Beaches, Estuarine Systems and Shorelines



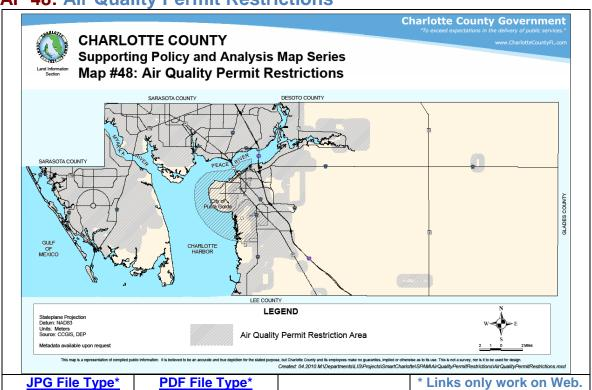
MAP 46: 2030 Growth Model



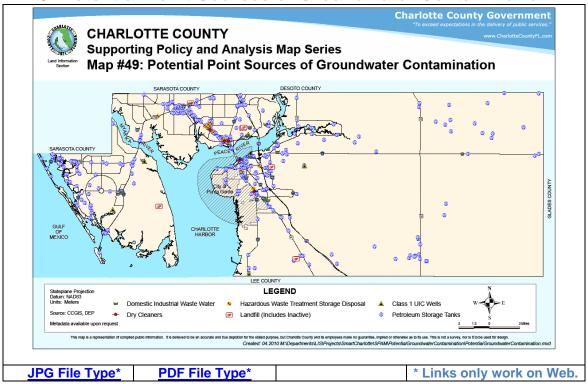
MAP 47: 2050 Growth Model



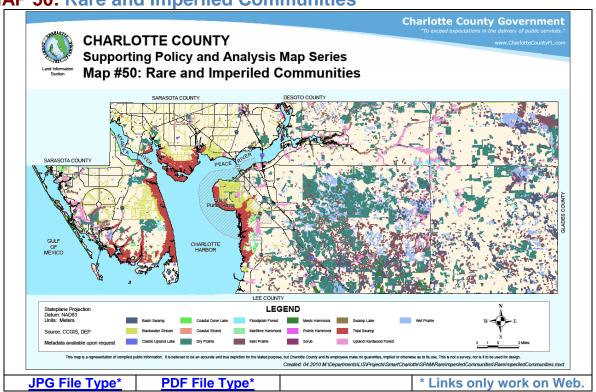
MAP 48: Air Quality Permit Restrictions



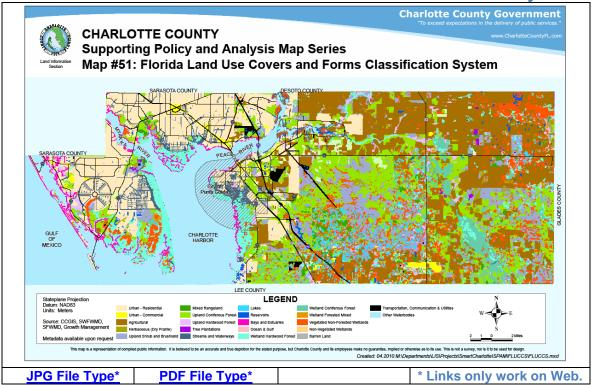




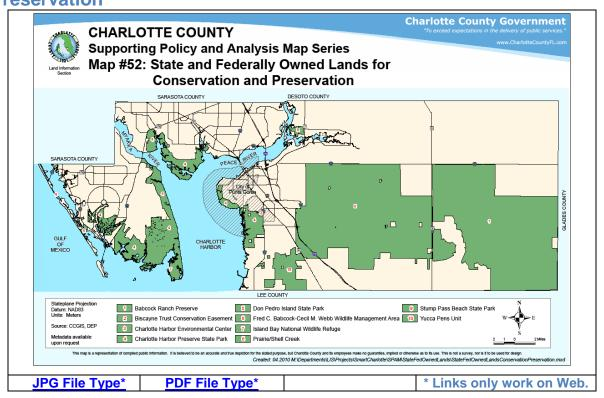
MAP 50: Rare and Imperiled Communities



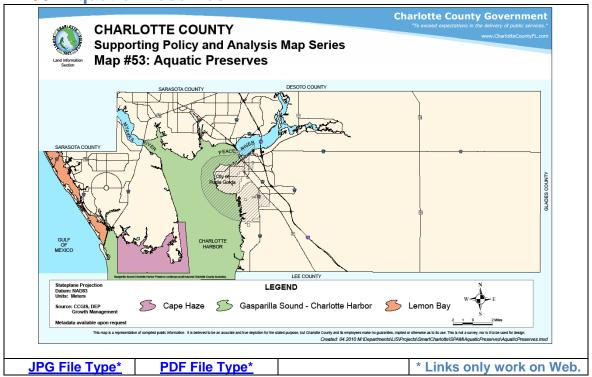
MAP 51: Florida Land Use Covers and Forms Classification System



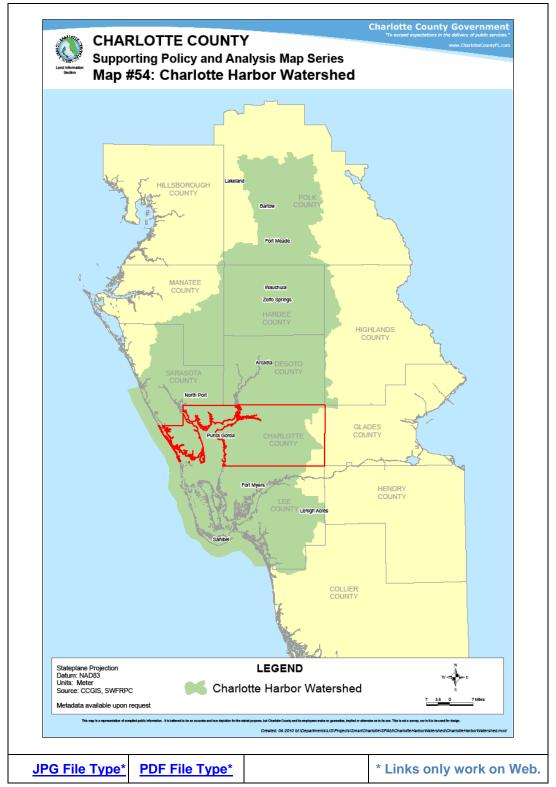
MAP 52: State and Federally Owned Lands for Conservation and Preservation



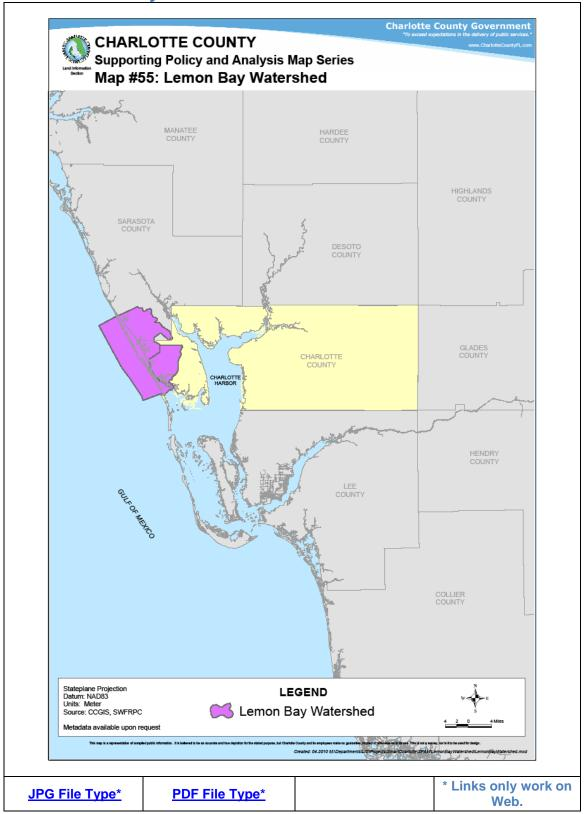
MAP 53: Aquatic Preserves



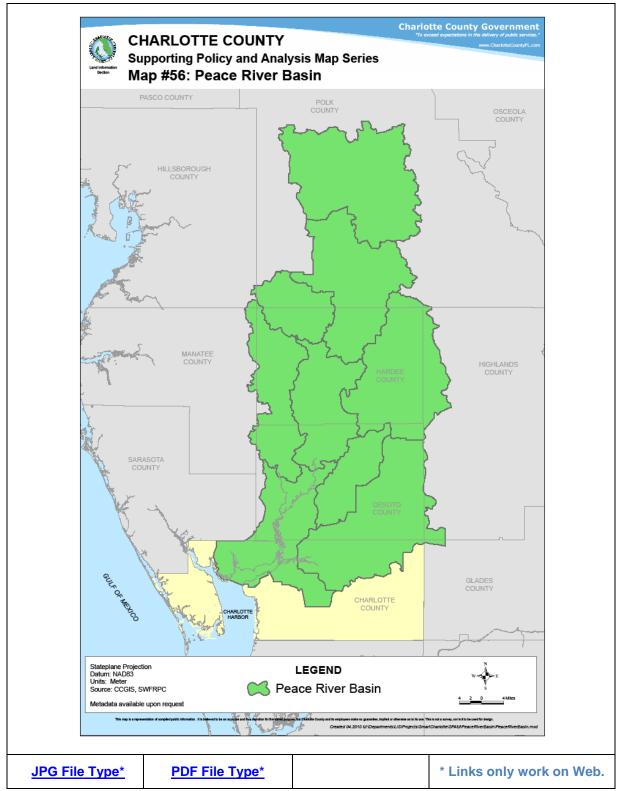
MAP 54: Charlotte Harbor Watershed



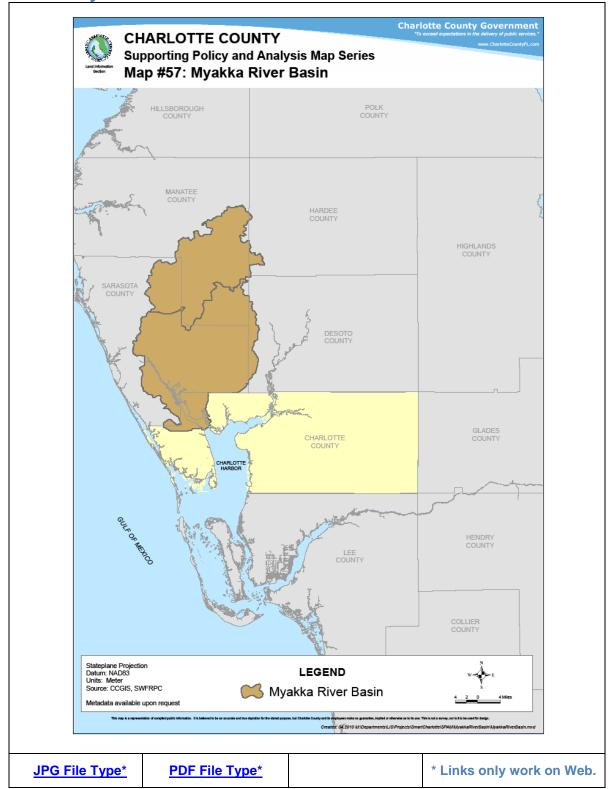
MAP 55: Lemon Bay Watershed



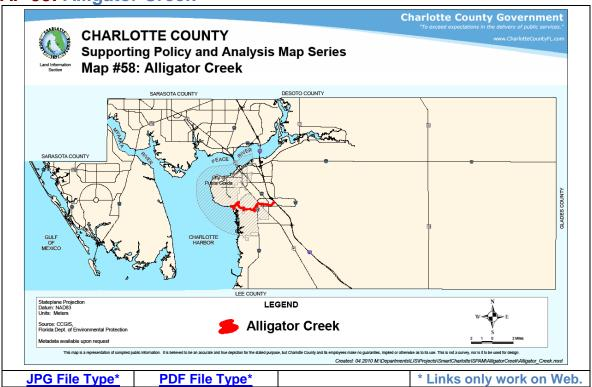
MAP 56: Peace River Basin



MAP 57: Myakka River Basin



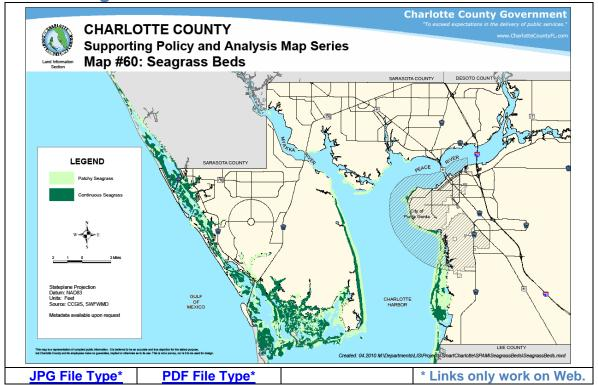
MAP 58: Alligator Creek



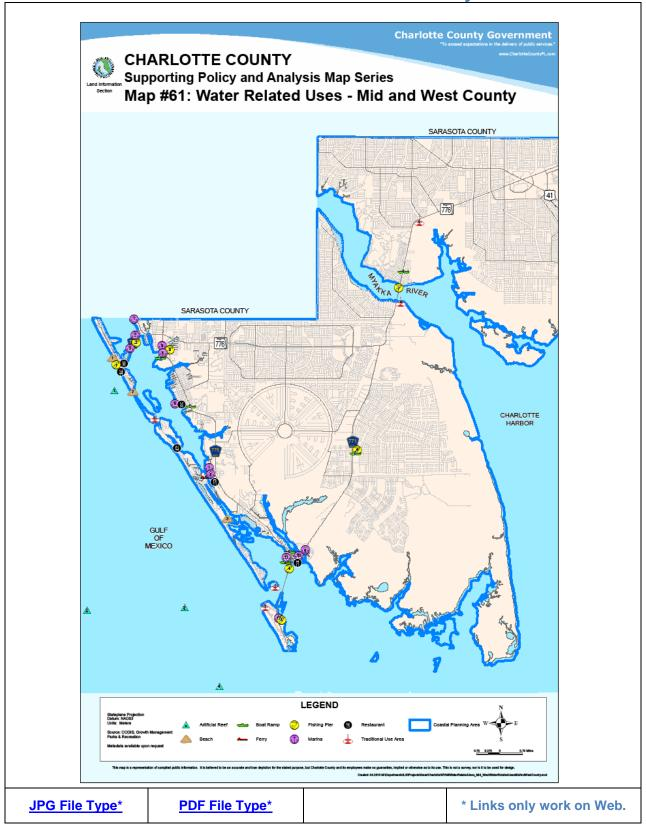
MAP 59: Water Quality Sampling Stations



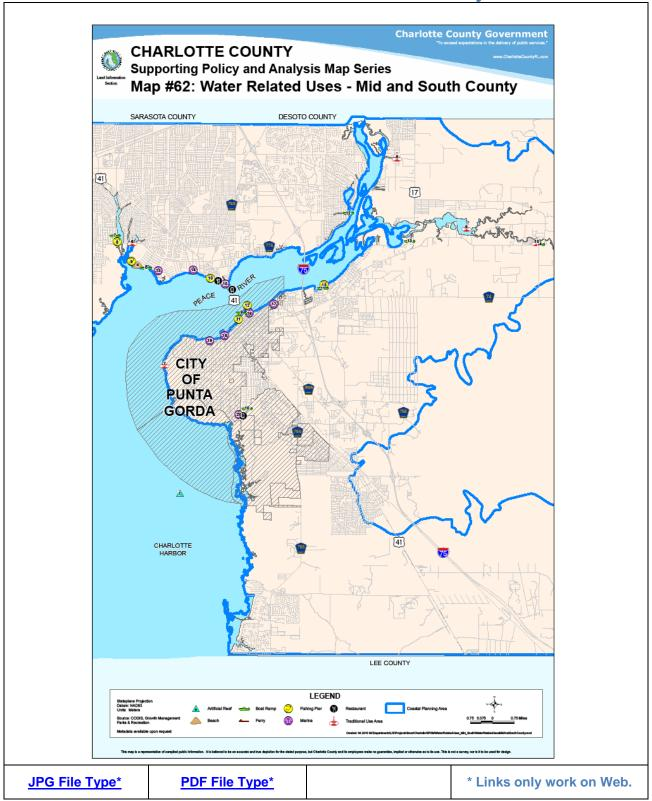
MAP 60: Seagrass Beds



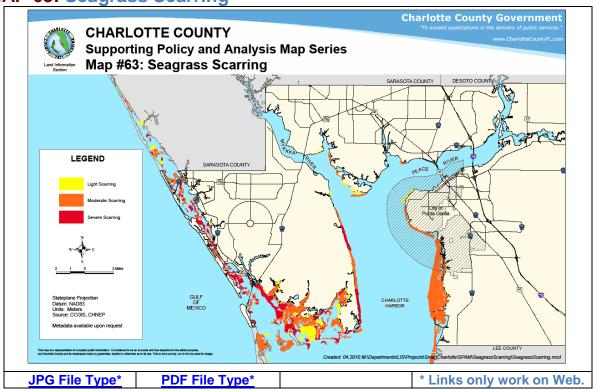
MAP 61: Water Related Uses - Mid and West County



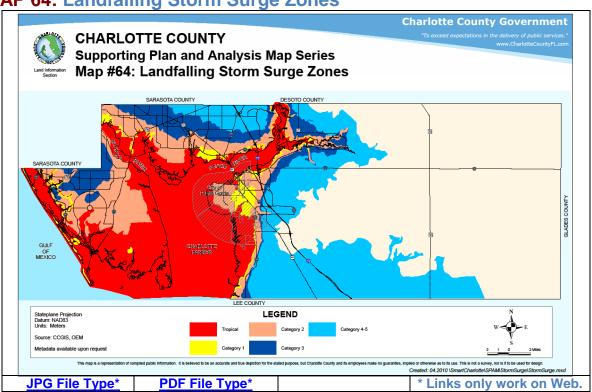
MAP 62: Water Related Uses - Mid and South County



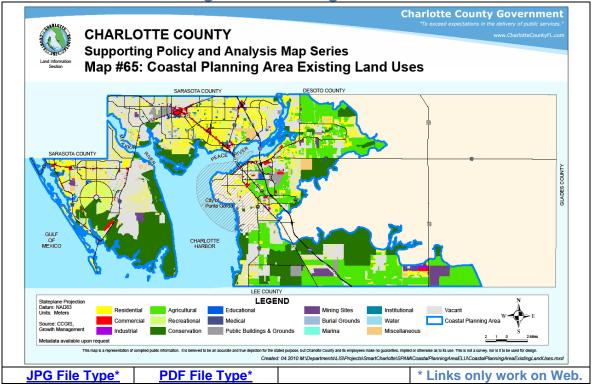




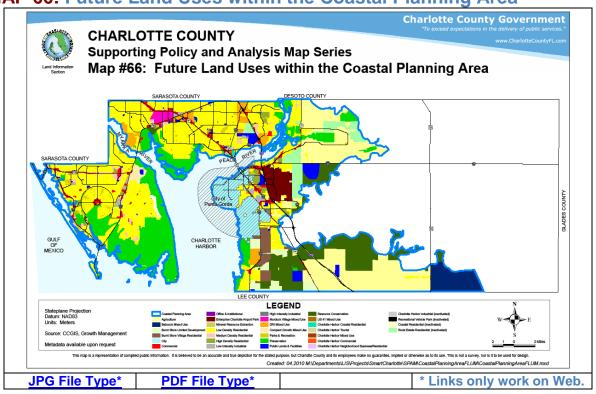
MAP 64: Landfalling Storm Surge Zones



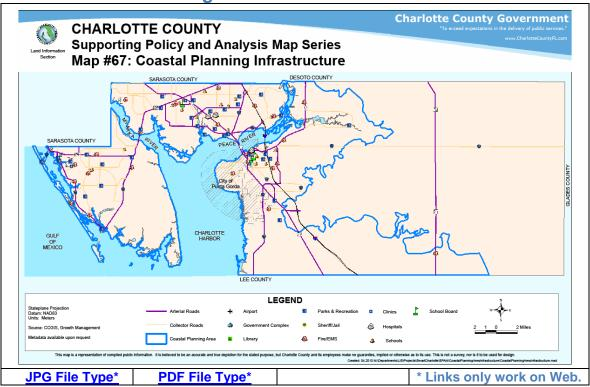




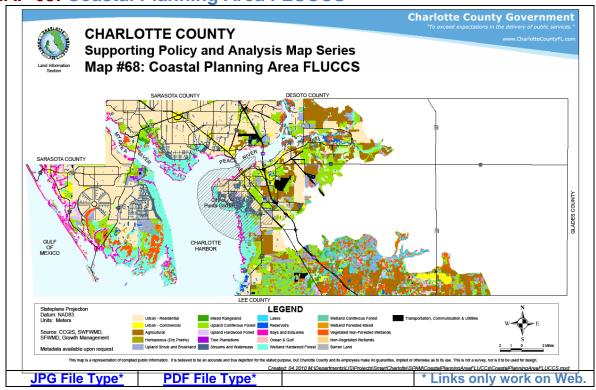
MAP 66: Future Land Uses within the Coastal Planning Area



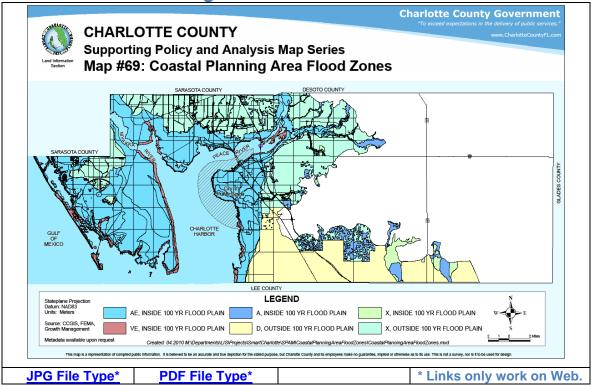




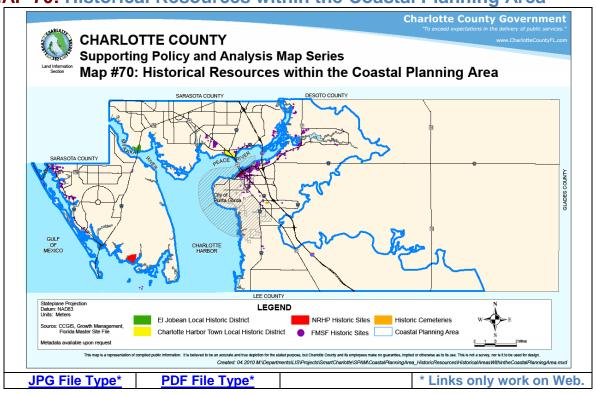
MAP 68: Coastal Planning Area FLUCCS



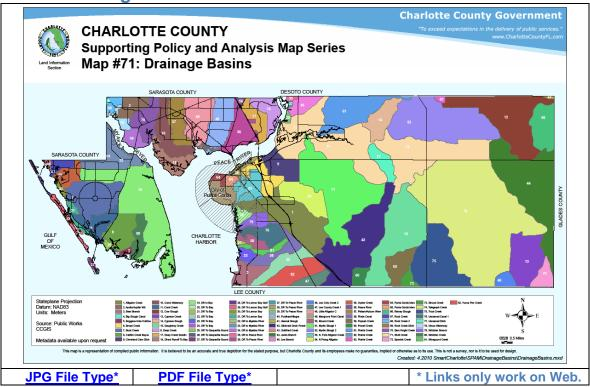
MAP 69: Coastal Planning Area Flood Zones



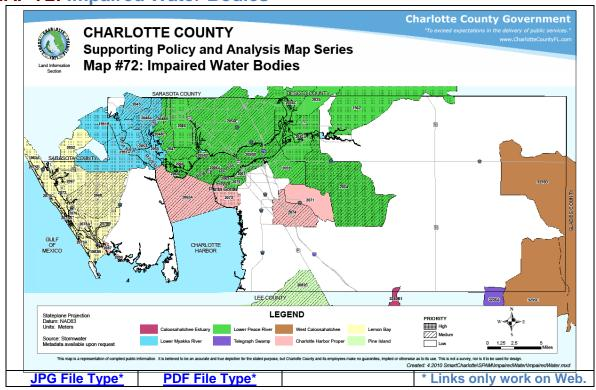
MAP 70: Historical Resources within the Coastal Planning Area



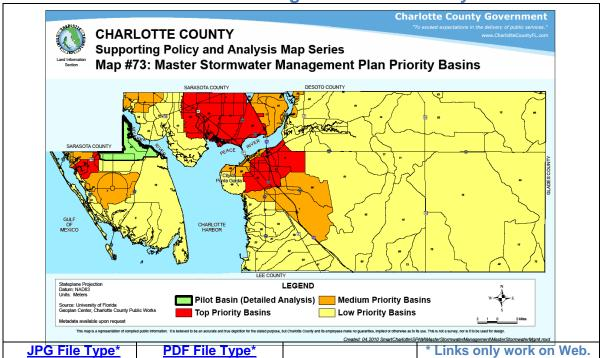
MAP 71: Drainage Basins



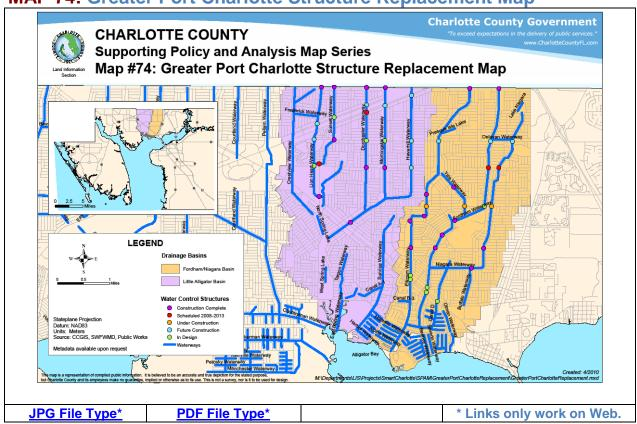
MAP 72: Impaired Water Bodies



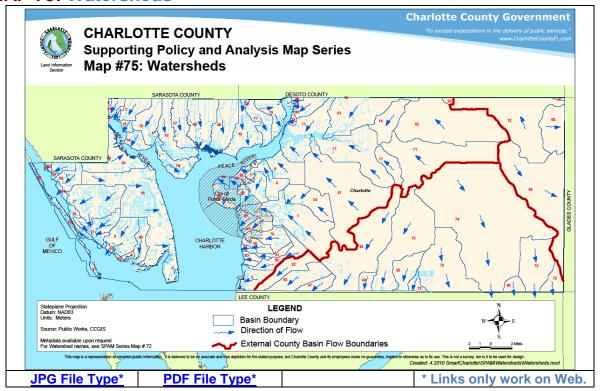
MAP 73: Master Stormwater Management Plan Priority Basins



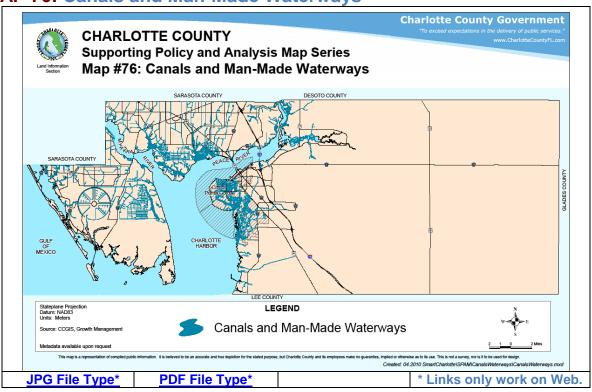
MAP 74: Greater Port Charlotte Structure Replacement Map



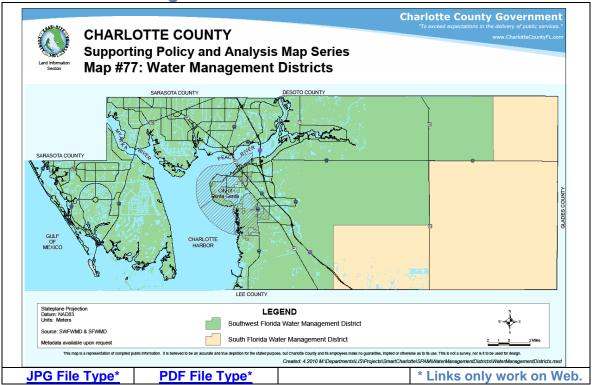
MAP 75: Watersheds



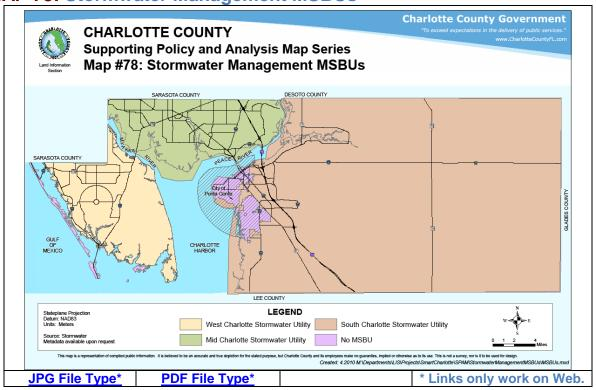
MAP 76: Canals and Man-Made Waterways



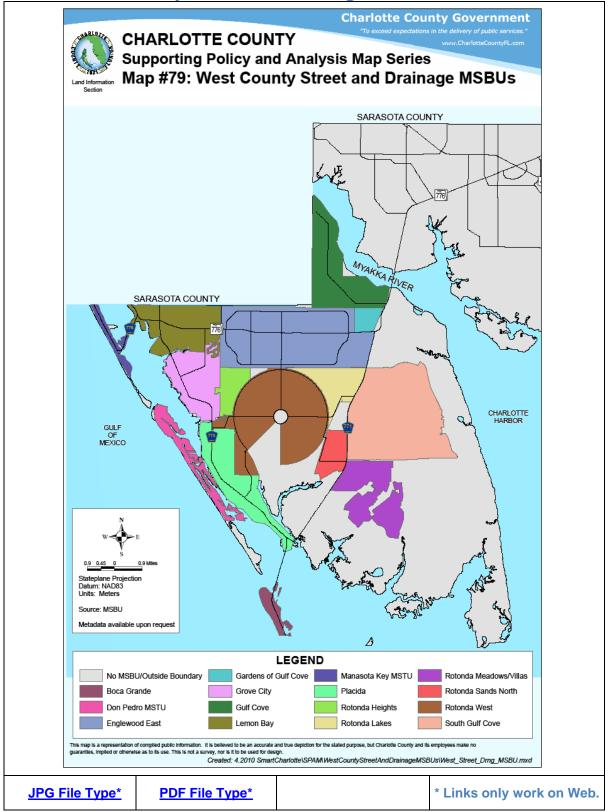
MAP 77: Water Management Districts



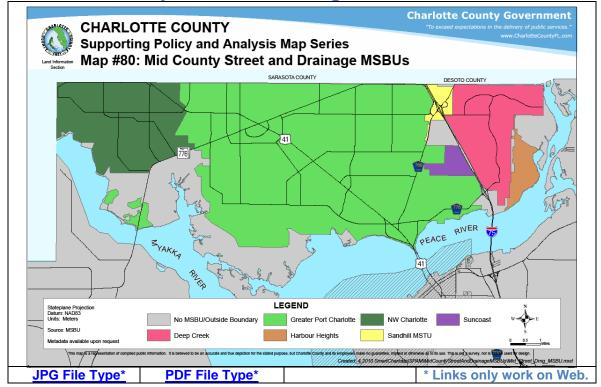
MAP 78: Stormwater Management MSBUs



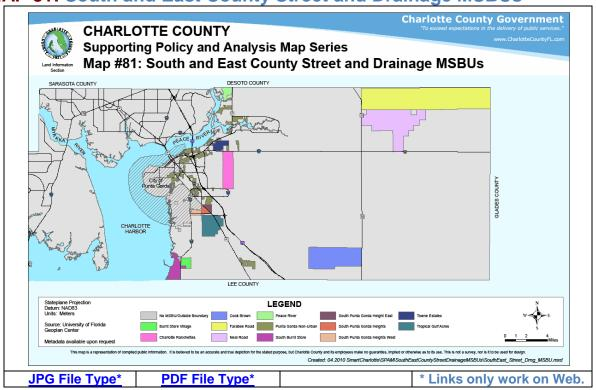
MAP 79: West County Street and Drainage MSBUs



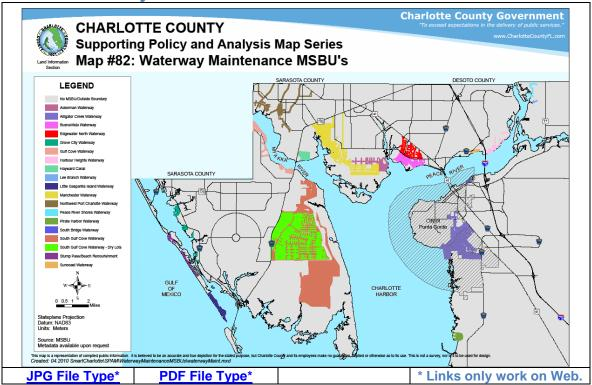
MAP 80: Mid County Street and Drainage MSBUs



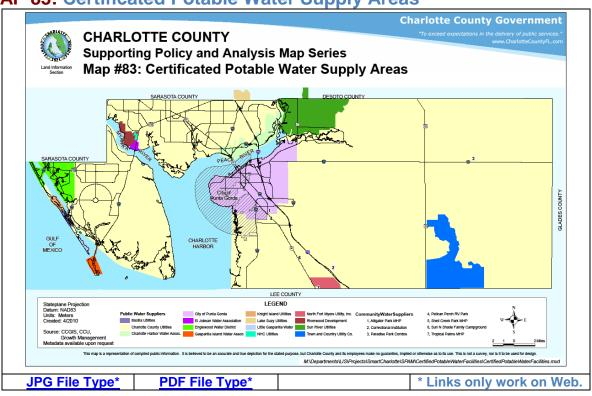
MAP 81: South and East County Street and Drainage MSBUs



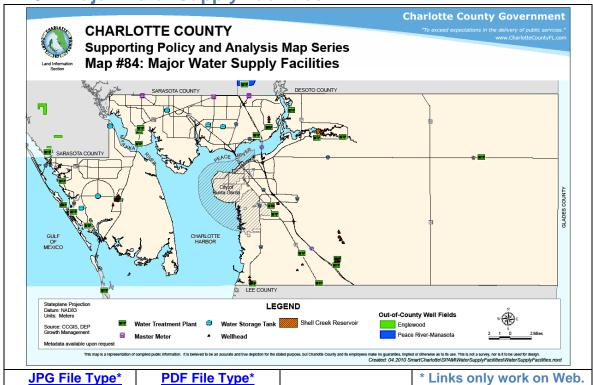
MAP 82: Waterway Maintenance MSBUs



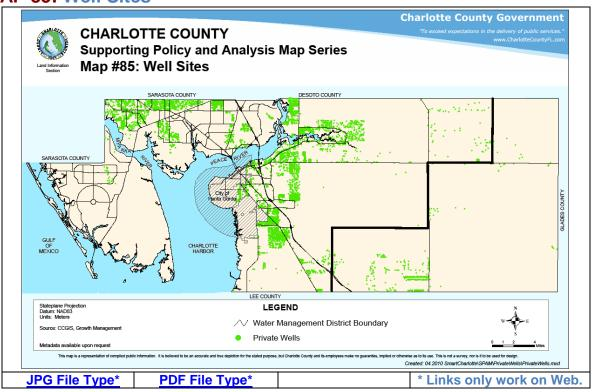
MAP 83: Certificated Potable Water Supply Areas



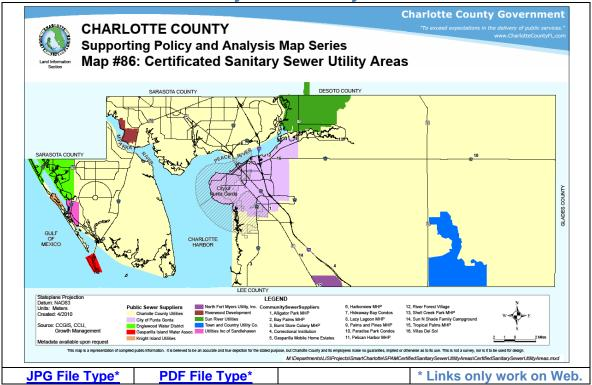
MAP 84: Major Water Supply Facilities



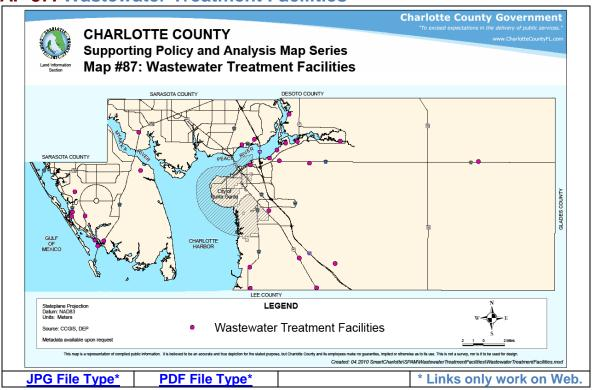
MAP 85: Well Sites



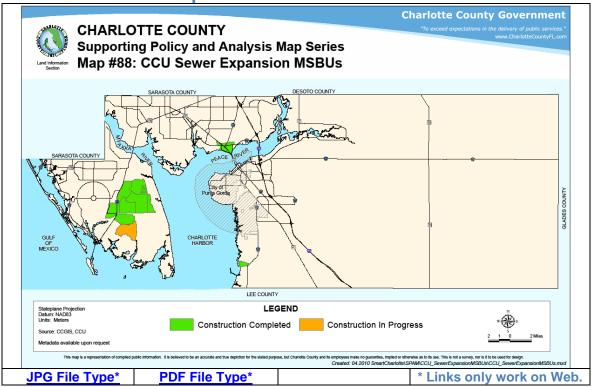
MAP 86: Certificated Sanitary Sewer Utility Areas



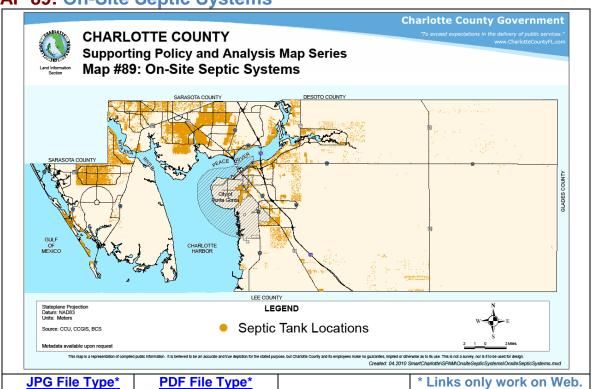
MAP 87: Wastewater Treatment Facilities



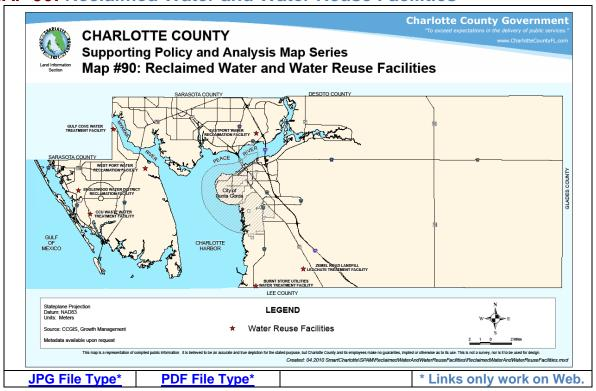
MAP 88: CCU Sewer Expansion MSBUs



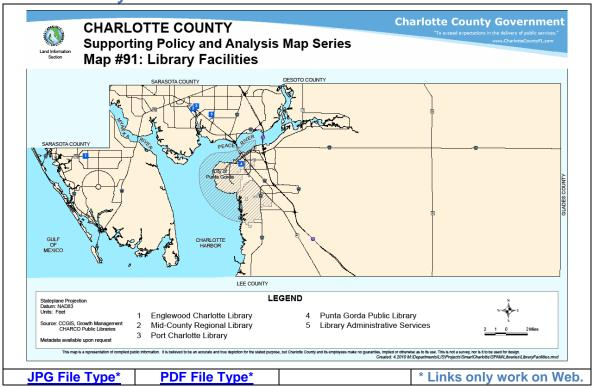
MAP 89: On-Site Septic Systems



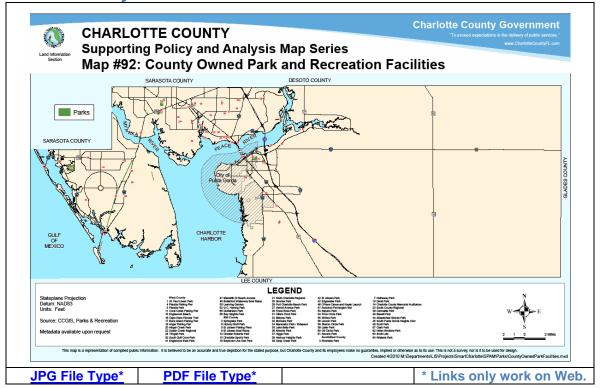
MAP 90: Reclaimed Water and Water Reuse Facilities



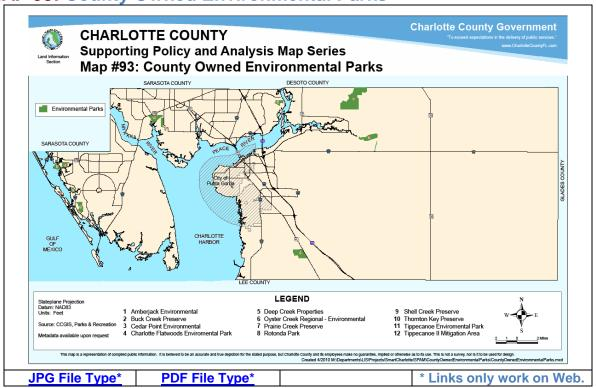
MAP 91: Library Facilities



MAP 92: County Owned Park and Recreation Facilities



MAP 93: County Owned Environmental Parks



MAP 94: Charlotte County and Coordinating Jurisdictions



MAP 95: City of Punta Gorda Proposed Annexations

