## WELCONE

### MYAKKA RIVER PARK MASTER PLAN PUBLIC METING

This is a public meeting to gather input on the needs and desires of the community for Myakka River Park. What do you want to see for the future of the park???











### NORTHERN PORTION OF SITE TO REMAIN IN NATURAL STATE AND HAVE NO ACCESS POINTS SECONDARY ENTRANCE PLAZA WITH SEATING, WATER EXPANDED -FOUNTAINS, AND SIGNAGE ROADWAY ENDS. LOT PROVIDED FOR NORTH PARK AMENITIES WITH **FUTURE ROPES** SIGNAGE **COURSE ALONG** EXISTING PARKING AND PULL -**VEGETATION** OUT AREAS NEXT TO EXPANDED ROADWAY CONNECTION TO MILE LONG TRAIL WITH SHADED SEATING SECONDARY OVERLOOK/ BOARDWALK AREA 10' WIDE HARD SURFACE MULTI-**PURPOSE TRAIL** AT 1.25 MILE LOOP OVERLOOK/ **BOARDWALK AREA** WITH ROCKING CHAIRS, BENCHES, AND SHADE STRUCTURE OPEN LAWN FOR PICNICS, FIELD **GAMES, AND ACTIVITIES** FISHING PIER/BOARDWALK PARKING SPOTS AND TERTIARY ENTRANCE FOR PEDESTRIANS AND CYCLISTS. ROUNDABOUT FOR KAYAK/ EXISTING VEGETATION BUFFER TO REMAIN PADDLE BOARD DROP OFF STEEN SOFT SCAPE NATURE TRAIL WITH OVERLOOKS WITH SEATING SMALL PLAYCROUND AREA WITH NATURE PLAY ELEMENTS VEGETATION A WETLANDS TO ENTRANCE TO PRIMARY CIRCULATION VIEWS INTO PARK, PAVER ENTRANCE INTO RESTROOM/ PARKING AREA PRIMARY ENTRANCE TO MYAKKA RIVER PARK TIRTIARY ENTRANCE WITH PARK USERS OVERLOOK SEATING AREA WITH SIGNAGE PULL OFF/PARKING AREA PROVIDED ALONG ROADWAY EXISTING VEGETATION / BUFFER TO REMAIN

### MYAKKA RIVER PARK SITE DESIGN




















### MYAKKA RIVER PARK PHASE 1 SITE DESIGN

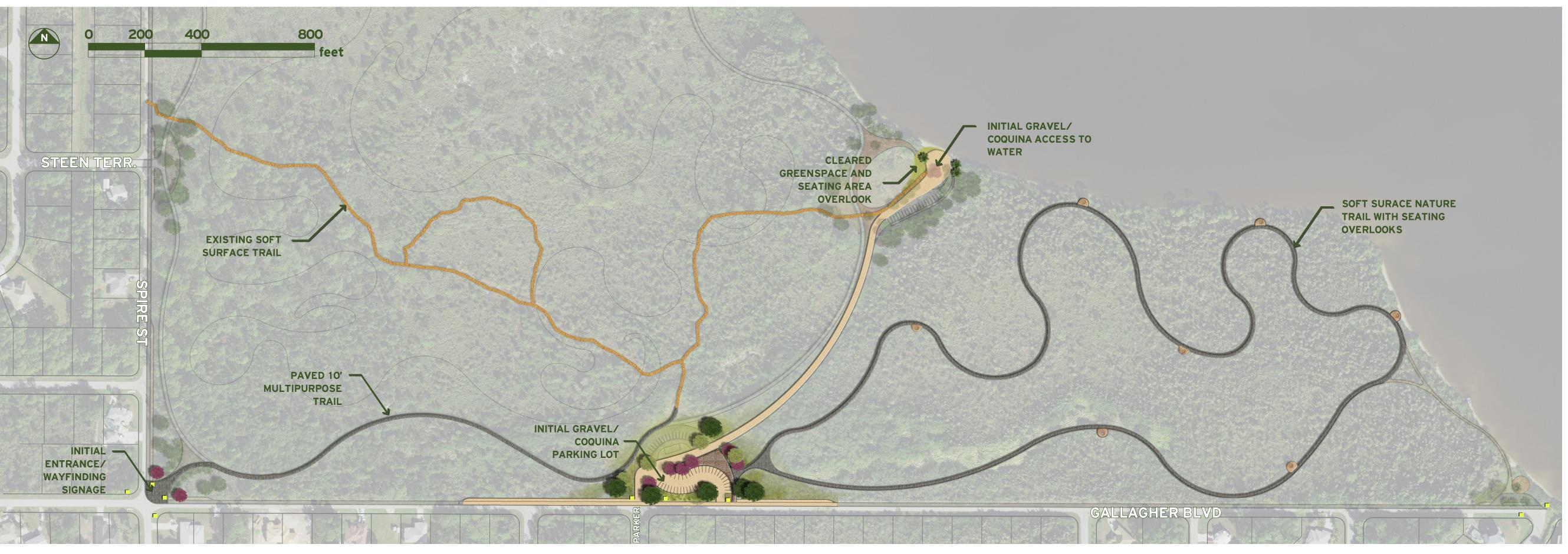


























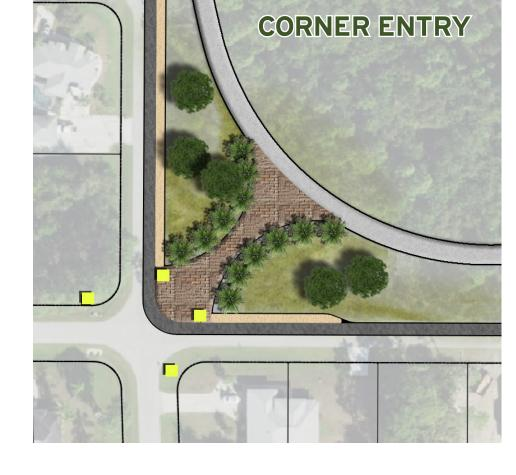
# NORTHERN TURN AROUND + ROPES COURSE















MYAKKA RIVER PARK SITE DESIGN







