

## **South County Mowing Schedule**



#### Punta Gorda Non-Urban:

• November, May, June, July, August

#### Town Estates:

• November, May, June, July, August

#### Peace River Shores:

November, May, June, July, August

#### Pirate Harbor/Woodland Estates:

• October, November, December, May, June, July, August, September

### South Punta Gorda Heights:

• November, May, June, July, August

### South Punta Gorda Heights East:

• November, May, June, July, August

## South Punta Gorda Heights West:

• November, May, June, July, August

## **Tropical Gulf Acres:**

November, May, June, July, August

## Road and Bridge System:

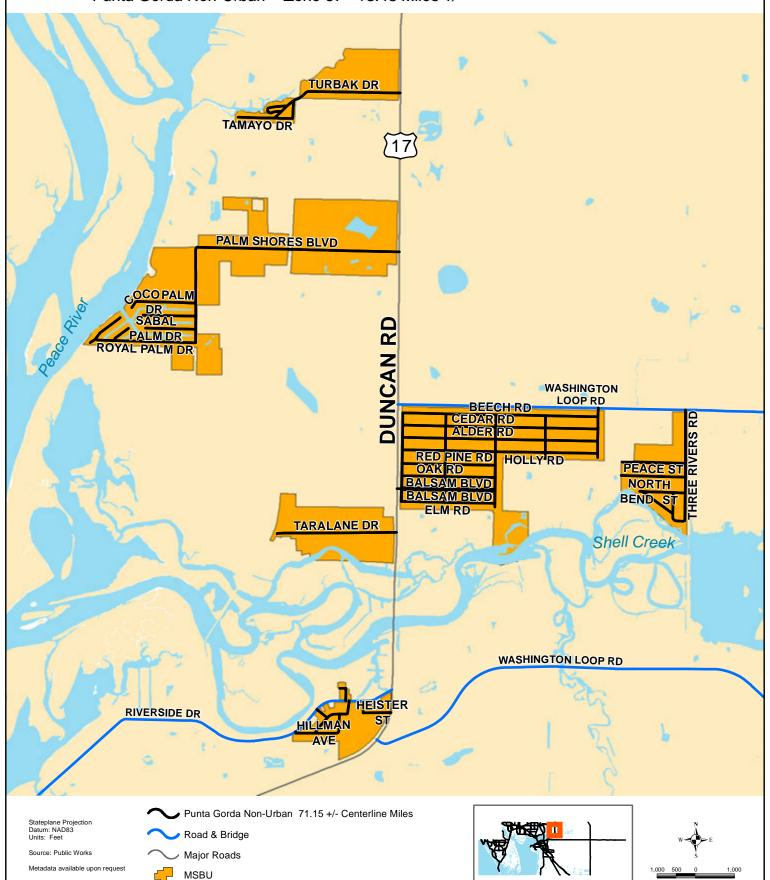
• November, April, May, June, July, August, September

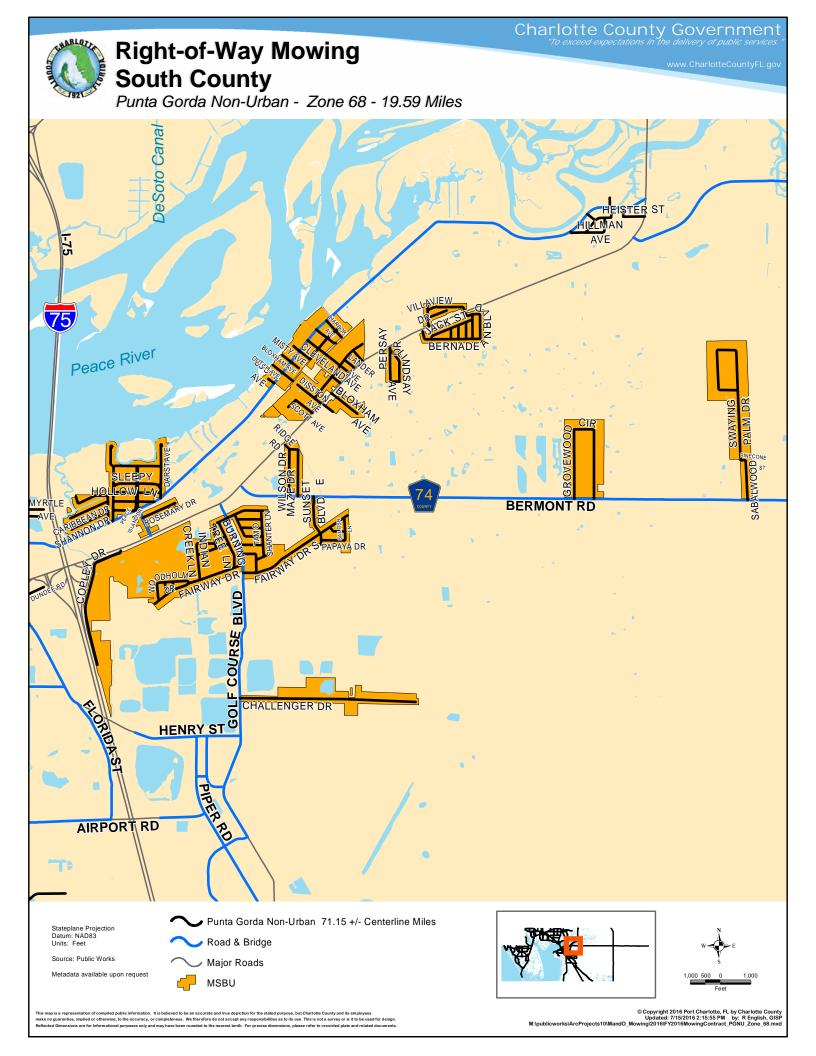
This map is a representation of compiled public information. It is believed to be an accurate and true depiction for the stated purpose, but Charlotte County and its employees make no guaranties, implied or otherwise, to the accuracy, or compileteness. We therefore do not accept any responsibilities as to its use. This is not a survey or is it to be used for design Reflected Dimensions are for informational purposes only and may have been rounded to the nearest tenth. For precise dimensions, please refer to recorded plats and related documents


© Copyright 2016 Port Charlotte, FL by Charlotte County Updated: 7/20/2016 7:19:25 AM by: R English, GISP M:\publicworks\ArcProjects10\MandO\_Mowing\2016\F72016\Mowning\Contracts (RoadandBridge\_South\_max





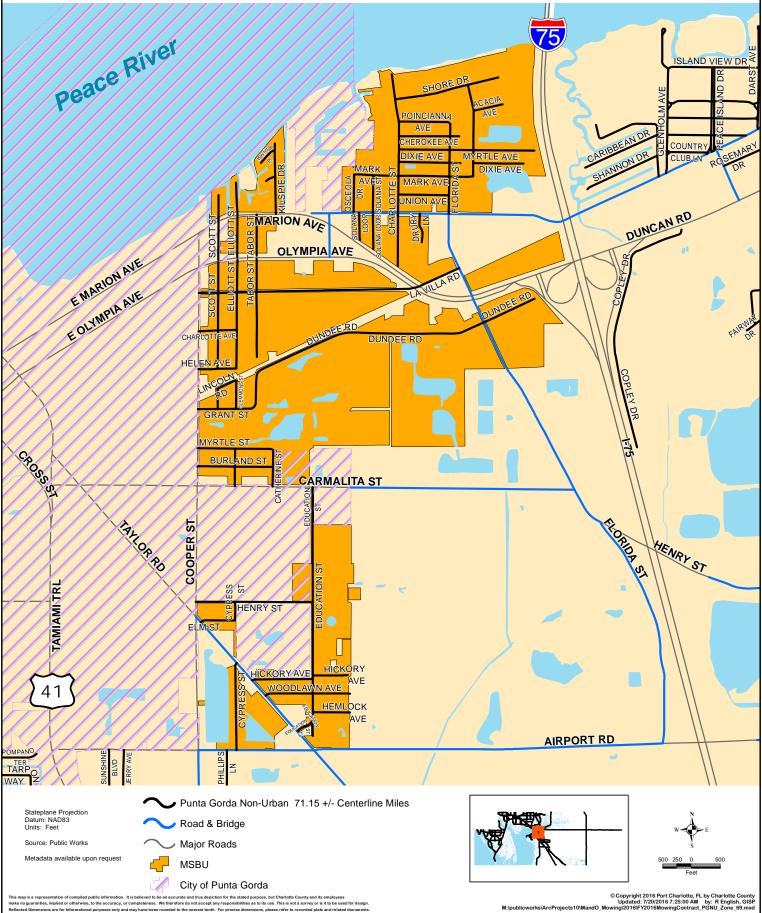








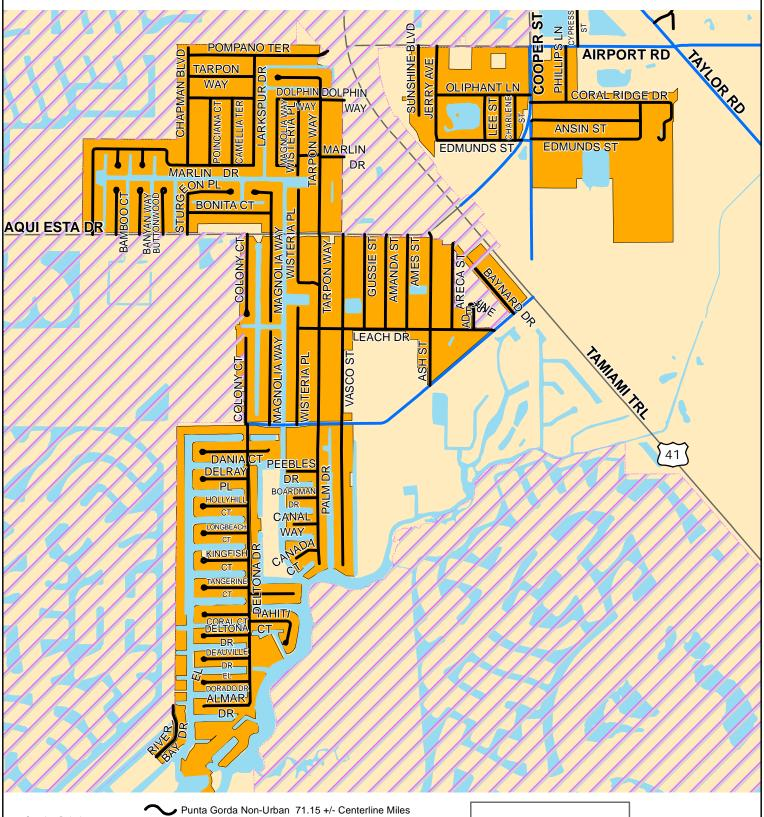
Punta Gorda Non-Urban - Zone 69 - 11.82 Miles







Punta Gorda Non-Urban - Zone 70 - 16.02 Miles



Stateplane Projection Datum: NAD83

~

Road & Bridge

Source: Public Works

Metadata available upon request

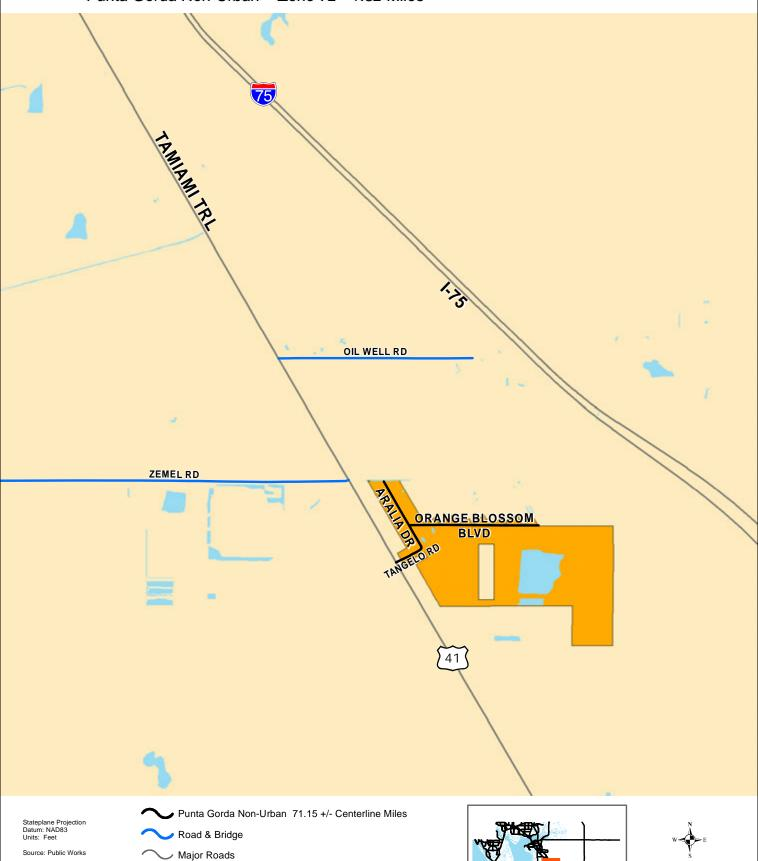


City of Punta Gorda









MSBU

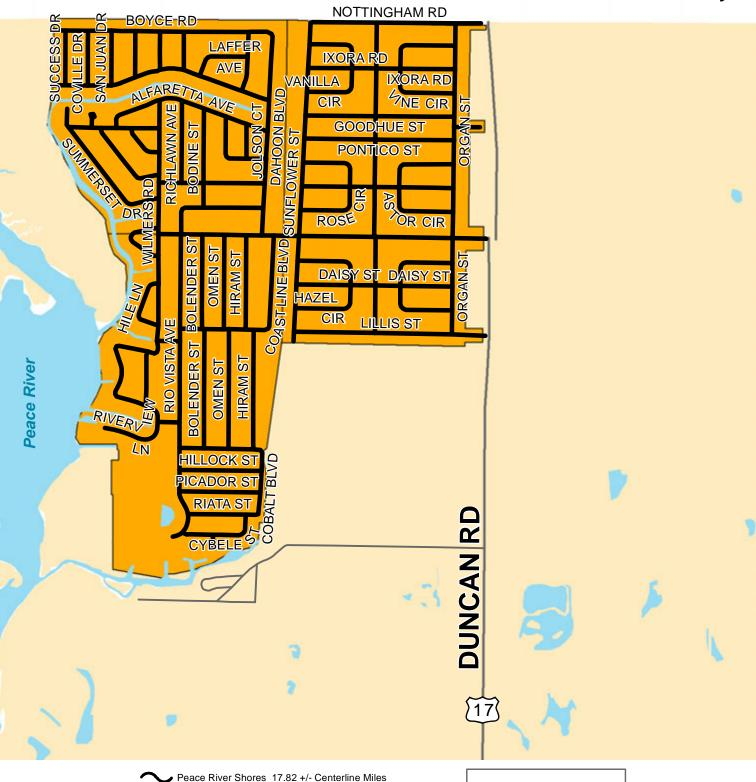
Metadata available upon request





Peace River Shores 17.82 +/- Centerline Miles

#### **DeSoto County**



Stateplane Projection Datum: NAD83 Road & Bridge

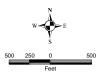
Source: Public Works

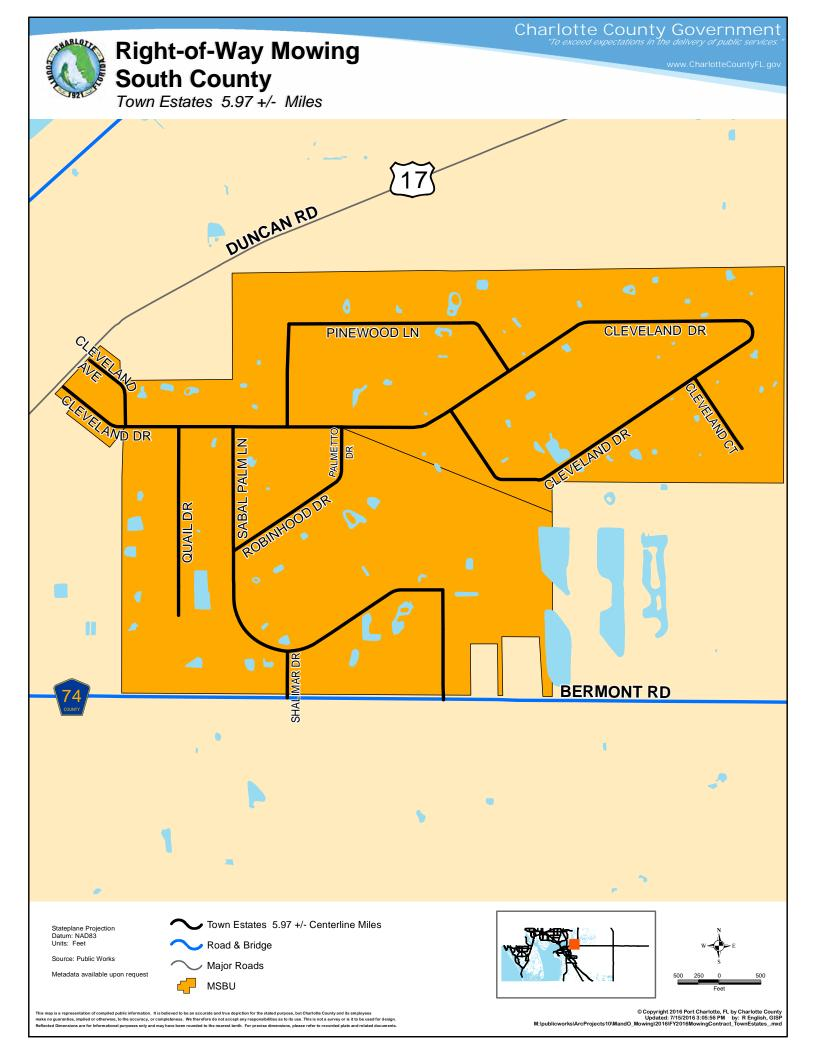
Metadata available upon request

Other Streets

MSBU



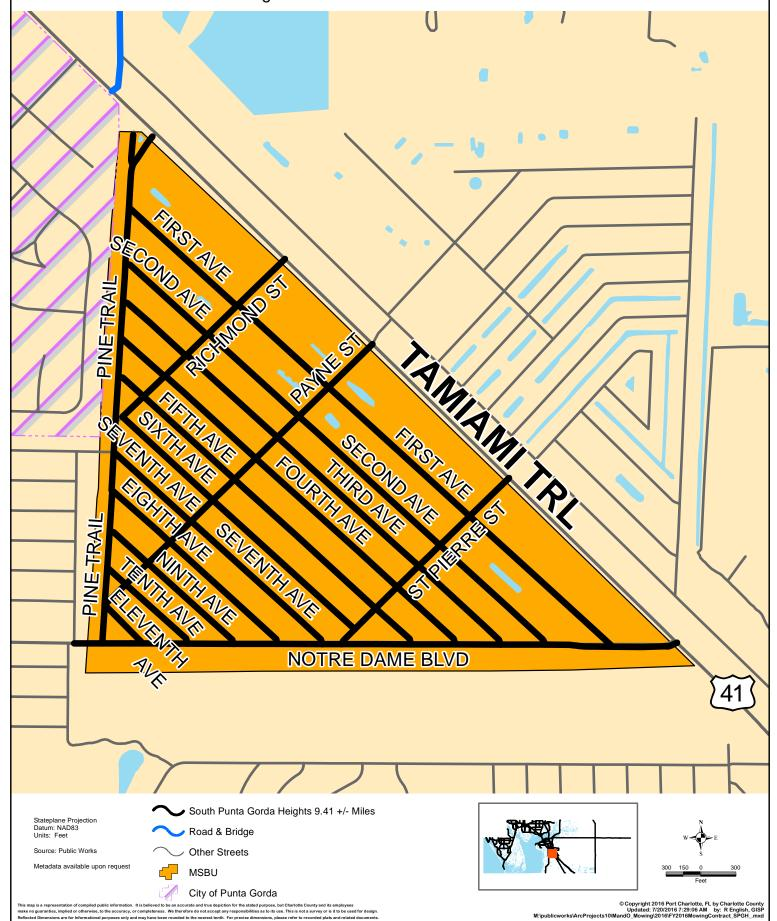








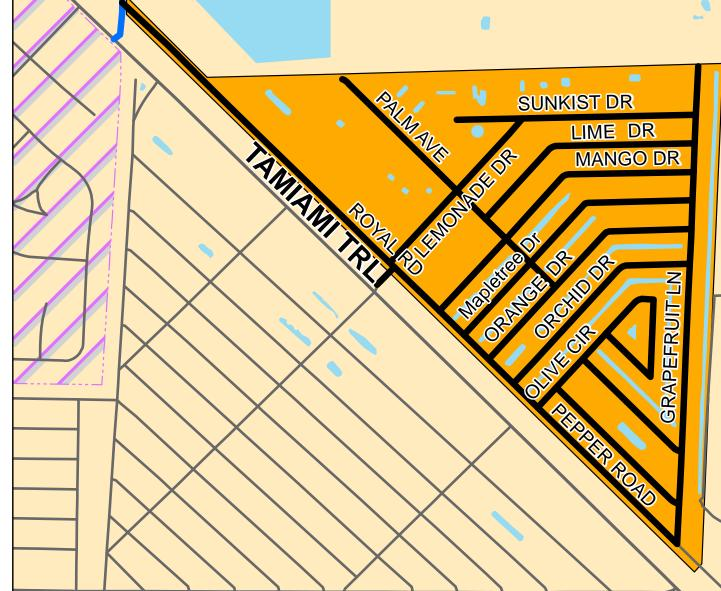
South Punta Gorda Heights 9.41 +/- Centerline Miles







South Punta Gorda Heights East 6.49 +/- Centerline Miles



# **NOTRE DAME BLVD**

Source: Public Works

Metadata available upon request

South Punta Gorda Heights East 6.49 +/- Miles



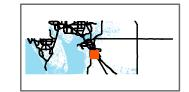
Road & Bridge



MSBU



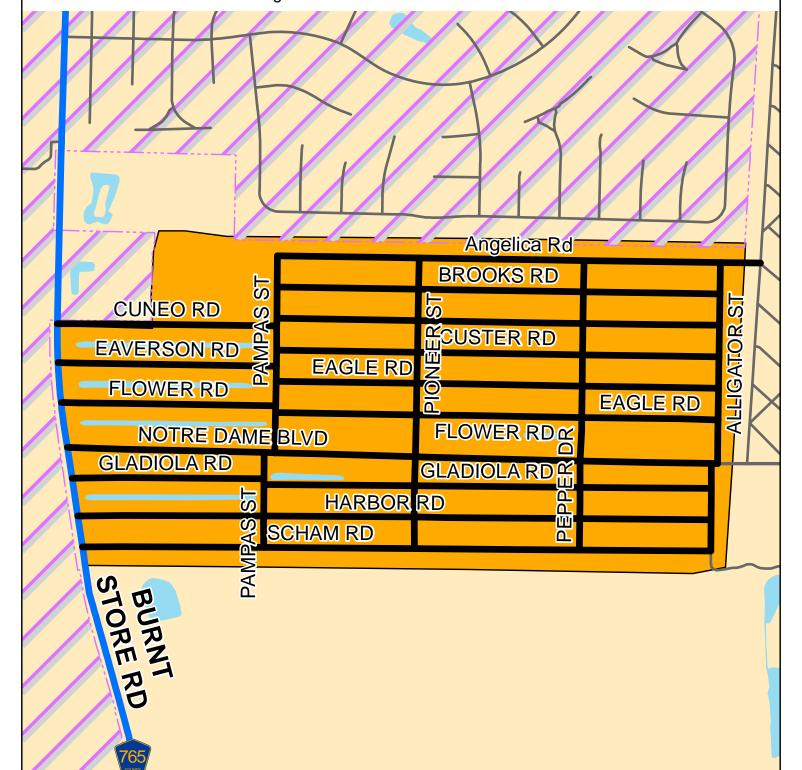
City of Punta Gorda





**Right-of-Way Mowing South County** 

South Punta Gorda Heights West 11.09 +/- Centerline Miles



Source: Public Works

Metadata available upon request



South Punta Gorda Heights West 11.09 +/- Miles



Road & Bridge

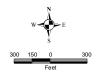


MSBU



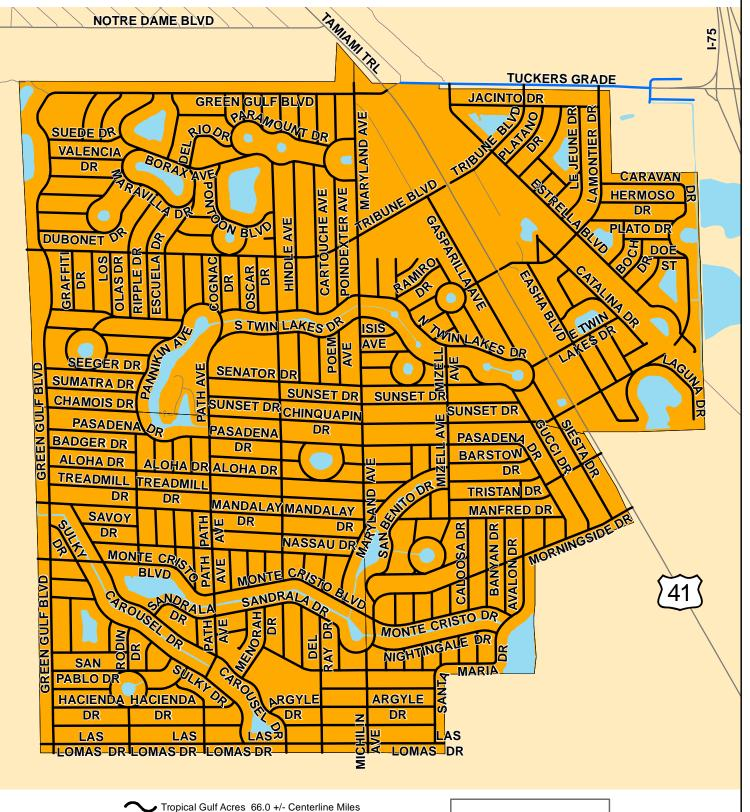
City of Punta Gorda











Source: Public Works

Road & Bridge

Other Roads

Metadata available upon request







MSBU

Metadata available upon request